




TABLE OF CONTENTS

Letter from the Mayor 5									
Letter from the Commissioner 7									
1.0	INTRO	ODUCTION		3.0	METHODOLOGY		5.0	CONCLUSION	
1.1 1.2	Philos Docur	ophy ment Development	10 26	3.1	Applying Sustainability to Chicago Streets	70	5.1	Public Process and Profess Contributions	ional 114
		'		3.2	Strategies	72	5.2	On-going Committees	115
							5.3	Acknowledgements	116
2.0 PRIORITIES + POLICIES			4.0	IMPLEMENTATION		5.4	Task Force Members	117	
2.1	Environmental Categories, Objectives, Requirements,		32	4.1	Processes	78	5.5 5.6	Glossary Photo Credits	120 122
			32	4.2	Matrices	80	3.0	Photo Credits	122
2.2				4.3	Worksheets	90			
			34	4.4	Illustrative Scenarios	92			
	W EN MW CA BC UE	Water Energy Materials + Waste Climate + Air Quali Beauty + Communi Urban Ecology	•	4.5	Use of this Manual	110			
	CM	Commissioning							





OFFICE OF THE MAYOR CITY OF CHICAGO

121 N. LaSalle Street • Chicago, Illinois 60602 www.cityofchicago.org • @chicagosmayor

Dear Fellow Chicagoans,

When we released Sustainable Chicago 2015 last year I stated that "A sustainable Chicago is a city that spends less on energy use with each passing year, creates good-paying jobs in up-and-coming industries, responsibly maintains and upgrades its infrastructure, and ensures every Chicagoan has the opportunity to live a healthy and active lifestyle."

The "Sustainable Urban Infrastructure Guidelines and Policies" fulfills many of those goals. Our city's commitment to create a sustainable city is more fully realized by implementing this document. It will help create a healthier, more beautiful city, drive the creation of new "green" jobs, and make our infrastructure more resilient.

The Chicago Department of Transportation—along with all of those who participated in creating this document—have helped advance Chicago's goal of becoming the most sustainable city in the country, and I thank you for your interest, support and commitment to our city. Working together, we make Chicago a great place to live, work, and play.



Rahm Emanuel
Mayor





DEPARTMENT OF TRANSPORTATION

CITY OF CHICAGO

30 N. LaSalle Street, Suite 1100 • Chicago, Illinois 60602 www.chicagodot.org • @ChicagoDOT

Dear Friends,

In 2012, **Chicago Forward** laid out the vision and mission for the Chicago transportation network. It committed to "Ensure that Chicago continues to be a vibrant international city, successfully competing in the global economy with a transportation system that provides high-quality service to residents, businesses and visitors - a system that offers a solid foundation for the city, regional and national economies, yet is sensitive to its communities and environment." The report shared concrete, measurable goals to achieving that vision. More specifically, in **A More Sustainable City** chapter CDOT committed to continue to be a leader in innovating and demonstrating to the nation the value and viability of building green. I am pleased to present one of the many forward movements to creating a more sustainable city, Chicago's Sustainable Urban Infrastructure Guidelines and Policies.

The Sustainable Urban Infrastructure Guidelines and Policies encapsulates all of the innovative techniques we have been employing for years and expands to incorporate new elements in our work to further create a sustainable infrastructure for our residents, businesses and visitors. The purpose of the Sustainable Urban Infrastructure Guidelines was to establish an agency and city-wide approach for integrating environmental performance goals into infrastructure design. It focuses on all aspects of our infrastructure including water, energy, materials & waste, placemaking, economics, commissioning, urban ecology, and climate & air quality. These policies are fully aligned and integrated with the complete streets process and comprise a progressive set of guidelines for infrastructure and the public realm. The transportation right-of-way is an essential component for improving environmental conditions as well as mobility and accessibility in Chicago.

Additionally, we have validated through past pilot projects that the use of sustainable practices on projects actually come in under budget and achieve innumerable economic benefits. This holistic approach to urban infrastructure will ensure a sustainable future for Chicago.



AN

Gabe Klein

Collaboration within CDOT, numerous City Departments and partner agencies were critical to the successful development of effective design standards. We are thankful to all of our project partners who will transform these policies and guidelines into our urban landscape for decades to come.

Commissioner, Department of Transportation



1.0 INTRODUCTION

.1	Philosophy			1

Goals for Streets and Urban Infrastructure

Mission, Purpose and Need

Core Values

Three Parts to a Great Street

Return on Sustainable Investment

Pilots to Programs

1.2 Document Development

26

How to Navigate the Document

Who is the Audience?

Coordination

How will CDOT Measure Progress?

How does environmental data drive this process?

How was this document developed?

Process Roll-Out

1.1 PHILOSOPHY



GOALS FOR STREETS AND URBAN INFRASTRUCTURE

The urban form, with its density, public transit, and walkable neighborhoods, is a sustainable way for humans to live. Therefore, how to design and maintain a city is critical to creating a sustainable ecosystem—one that provides not only for today's needs but for the needs of future generations, and one that takes not only humans into account but all life. To achieve this goal, cities must end the "business as usual" approach and become caretakers for both the people they serve and the environment in which they live.

The City of Chicago is working toward this goal on many fronts. One of the most important, however, is rethinking how to plan, design, build, and maintain its public right-of-way, which represents 23 percent of its land area and more than 70 percent of its public open space. Comprising more than 4,000 miles of streets and 2,100 miles of alleys, these mostly paved surfaces contribute significantly to environmental challenges, including stormwater management, water use, urban heat island effect, energy use, and waste management.

The City of Chicago has earned national forward-thinking recognition for its commitment urban environmental to sustainability. Federal, state, and municipal decision makers look to Chicago's leadership on such issues as green roofs, green-building permitting, green alleys, sustainable streets, bicycle and public transportation planning, park and open space development, and urban wildlife habitat preservation. These guidelines build on these earlier and ongoing efforts and capture the lessons learned from hundreds of green-infrastructure pilot projects that have been installed throughout the city, as well as national best practice. They outline how green infrastructure can be fully integrated into all aspects of the public right-of-way to enrich the urban fabric and create resiliency. These guidelines establish more than 80 requirements, standards, and policies to help ensure Chicago's progressive solutions to environmental issues and its commitment to improving quality of life are integrated across the full spectrum of projects and regulatory responsibilities performed by the Chicago Department of Transportation (CDOT) and those that work in the public right-of-way.

MISSION, PURPOSE AND NEED

It is with all of this in mind that the mission statement for this document was developed.

The Sustainable Urban Infrastructure Guidelines and Policies will embrace and expand upon the environmental benefits of Complete Streets and Placemaking guidelines to help create and maintain a city where all Chicagoans benefit from a high quality of life without depleting our natural resources.

This mission statement is further supported by three purpose and need statements, which express the high-level outcomes and goals of the principles, objectives, requirements and processes outlined in the following chapters.

- To create a safe, livable, and sustainable city with great streets and healthy places.
- To provide simple, pointed design, construction, and maintenance guidance for the creation of a sustainable urban infrastructure for all Chicagoans.
- To prepare the city's infrastructure to respond to the challenges of climate change and enact policies to reduce its negative impacts.



on investment to the city.

This document supports and builds on

citywide environmental plans, including

the Chicago Climate Action Plan that

was released in September 2008 and the

recently released Sustainable Chicago

2015 Plan. This document is an action

item in CDOT's Chicago Forward Action

Agenda, and it works in concert with other

CDOT documents—including the Complete

Streets Chicago guidelines and forthcoming

placemaking guidelines—to define a

process and clear guidance to ensure great streets and transportation infrastructure.

Furthermore, this document is supported

by many program-specific plans (e.g., the

Streets for Cycling Plan 2020 and Chicago

Pedestrian Plan) and technical manuals

(e.g., the Street Design Guidelines). Together these documents not only create safe and

livable streets, they help ensure the greatest

financial, social, and environmental return

CORE VALUES





Michigan Avenue



The Public Right-of-Way is Public Space:

By understanding that the public right-of-way is public space, we understand why it is critical that the right-of-way is planned, designed, built, and maintained for all Chicagoans. Public space is a valuable asset that is held in trust for the people. Consequently, it is critical that the greatest value be derived from every dollar invested in its construction and upkeep. Sustainable infrastructure is not only good for the environment, it is a good investment. Sustainable infrastructure achieves this goal because it is designed to address social, environmental, as well as economic performance.

Streets For People

As stated in Complete Streets Chicago, streets should be designed to optimize pedestrian mobility for all types of users, especially the most vulnerable. When this is done successfully, people can safely and enjoyably stroll, bike, take transit, or drive. Streets must also be designed as places—places where people want to live, work, and play—that celebrate our city's diversity, culture, and unique neighborhoods. Streets for people are designed in collaboration with communities to create a sustainable and beautiful city.

Healthy Places

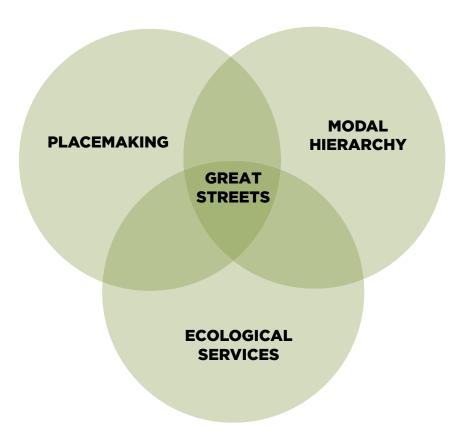
The design of the city's infrastructure can help reinforce our health and the health of our environment. Reducing the use of fossil fuels and introducing innovative materials and landscaping leads to cleaner air and better, safer facilities for walking, bicycling, and all forms of active transportation. All these activities directly link to improving individual health as well as creating a healthy ecosystem. Furthermore, "healthy places" create a healthy region by reducing combined sewer overflows and creating cleaner air and stronger regional economies.

Climate Resilience

To create infrastructure that functions under changing climactic conditions, Chicago has been leading the way on greenhouse gas mitigation and adaptation strategies, and continues to focus on reinforcing and reconceiving its civic facilities to cope with long-term trends and unexpected shocks. Climate resilience is embedded in the design philosophy of this document and is fundamental to creating sustainable infrastructure. Resilience reduces maintenance costs and liability over the lifetime of the infrastructure improvement.

THREE PARTS TO GREAT STREETS

Key to understanding the mission of this document is to understand its role and relationship to the Complete Streets and Placemaking guidelines. Together, these three documents define the key principles that CDOT believes create great streets and infrastructure. It is through the integration and careful balance of modal hierarchy, ecological services, and placemaking with good planning, design, construction, and maintenance that each individual project adds up to make a great city and provides the greatest environmental and social benefits at the least cost and with the best return on investment.









RETURN ON SUSTAINABLE INVESTMENT

The philosophy of this document is that while there are cost implications to some of the requirements—such as increased staff time in review and documentation, modest design fee increases while consultants adjust to new standards, and potential modest construction fee increases as the entire industry adopts and adapts to revised practice—the value of the increased investment reflected in these costs justifies the expenditure. Furthermore, many of the requirements lead to cost savings. The use of recycled materials, recycling construction waste, using energy efficient lighting, and reducing "grey" or "pipe" stormwater solutions are just a few of the examples that have been shown to reduce both capital and long term costs. For example, the successful construction bid for the Pilsen Sustainable Street Project was 21% less per block than the average per block cost of the 10 other similar projects bid that year. Soft costs can also be reduced by "adapting" our infrastructure to climate change. For example, street flooding can be eliminated or greatly reduced with stormwater best management practices. This reduces homeowner and business insurance claims, protects roadway infrastructure, maintains walkable and cycle-able sidewalks and streets, and reduces interruptions to economic activity.

This document took a particular look at the full cost and benefit of environmental best practices on CDOT pilot projects, which is often referred to as a sustainability valuation, sustainable return on investment. or calculation of the triple bottom line. In a fiscal reality where agencies must do more with less, investing in projects that deliver multiple benefits is the smartest approach. It is important to get the most out of every dollar invested. So when that dollar buys not just a physical project that enables mobility but also slows stormwater to reduce overflow events, improves air quality, reduces ambient temperatures for surrounding buildings, reduces energy use, and creates places where people want to live, we are making wise choices for the city's economy and future.

"Implementation of the Green Alleys program saw the cost of permeable concrete drop by 47% between original pilot alley installation and the term contract prices the very next year when it was made a program."





The results of the cost-benefit analysis carried out on CDOT's Pilsen Sustainable Street Project—an analysis that includes valuing the cost and benefits of ecological services and measurable quality of life improvements—helps communicate the full value of the investment to public and private stakeholders. This information assists CDOT and its partnering agencies as they make investment decisions through an understanding of how permeable pavement infiltration planters, recycled choices, plantings and placemaking content. elements comparatively pay back over time. The analysis also had a life-cycle cost component that included recurring maintenance and operations costs as well as disposal or replacement costs.

The Chicago region has several leaders integrating life-cycle cost analysis and environmental life-cycle assessment in decision making for infrastructure projects. The Illinois Tollway Authority has been using a framework life-cycle assessment tool to analyze various pavement choices. This means that several environmental characteristics of the material, including the impacts of extraction, processing, transportation, maintenance and disposal, are assessed and balanced to provide a score for the material. The result, ideally, is material that provides highquality performance and has no negative cumulative impacts.

CDOT has also found that partnering with other departments and agencies enables better outcomes at lower costs. Information sharing is a hallmark of partnerships, increasing the understanding across city agencies and departments of which practices lead to the best outcomes with lower lifecycle costs. This also means that when it comes time to make citywide decisions on commodities contracts, there is greater confidence in asking for and obtaining more competitive prices for innovative materials such as recycled aggregates and porous asphalt. In addition, partnerships across agencies and departments result in standardized requirements that drive market change. For example, when every agency requires recycled content or clean fleets, contractors and suppliers respond, making the investments necessary to compete in the Chicago infrastructure market. Implementation of the Green Alleys program saw the cost of porous concrete drop by 47 percent between original pilot alley installationand the term contractprices received the very next year when it was made into a program.

These partnerships also include working with non-governmental organizations, educational and research institutions to carry out commissioning of projects. Partnering with these organizations helps spread the wealth of knowledge gained from one project to many, throughout the region.

ACHIEVING CHICAGO AND ITS REGION'S SUSTAINABILITY PRIORITIES

The Chicago region has been on the cutting edge of sustainable infrastructure implementation through both integrated planning and project-specific mitigation. The regional and city sustainability plans form a framework for the Sustainable Urban Infrastructure Guidelines and Policies. They set the regional goals and citywide metrics that inform this documents specific performance metrics.

Strong leadership has been demonstrated through the GO TO 2040 plan—the long-range comprehensive plan for the Chicago region that includes Cook, DuPage, Kane, Kendall, Lake, McHenry, and Will Counties. This plan was guided and endorsed by stakeholder representatives from federal, state, county, and city governments, as well as regional transportation agencies, railroad companies, and private business. GO TO 2040 demonstrates a clear need for environmental mitigation and provides regional goals to preserve and enrich our water, energy, and open space resources.



The Chicago Climate Action Plan To

assess the impacts of climate change and to develop a plan for the future, the City of Chicago consulted leading scientists to describe various scenarios for Chicago's climate future and how those would affect life in the city. Chicago needs to achieve an 80 percent reduction below its 1990 greenhouse gas (GHG) emissions level by the year 2050 to do its part in avoiding the worst global impacts of climate change. Improved transportation options are one of the four GHG emissions mitigation strategies identified in the Chicago Climate Action Plan (CCAP), which estimates that 21 percent of the city's GHG emissions are produced by cars, trucks, buses, and trains. A broad set of organizations provided input throughout the CCAP transportation planning process, representing government agencies, private businesses, and non-profit stakeholders. Through this data-intensive and collaborative process, a portfolio of approximately 120 transportation ideas were generated to guide adaptation and mitigation efforts toward meeting the aggressive carbon reduction goals.



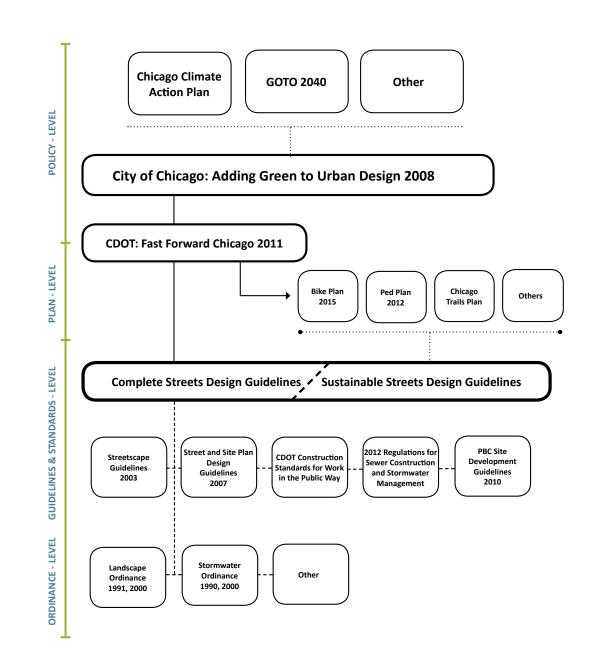
Green Infrastructure Vision

Communities, land-use planners, and conservation professionals use the Chicago Wilderness Green Infrastructure Vision (GIV) to inform their land-use planning. The GIV identifies 1.8 million acres that can be restored, protected, or connected through conservation and thoughtful, sustainable development practices. The GIV guides the protection and development of an accessible, interconnected network of healthy ecosystems that contribute to economic vitality and quality of life for all the region's residents. Chicago Wilderness members and communities implement the GIV at four scales: regional, community, neighborhood, and site.

SUSTAINABLE CHICAGO ACTION AGENDA

Sustainable Chicago 2015 The City of Chicago recently completed Sustainable Chicago 2015: Meeting the Challenge of the 21st Century. Sustainable Chicago 2015 is a sustainability roadmap that guides Chicago residents and businesses in laying out realistic and attainable steps to achieve a positive future. The plan offers a set of 24 goals and initiatives spanning seven categories that should be completed in the next three years. Several of these goals are specifically addressed through requirements detailed in the guidelines; several key actions directly correspond with the requirements and policies in these guidelines.

As well as resting within the regional and city policy and ecological framework, the Sustainable Urban Infrastructure Guidelines and Policies are part of a growing library of innovative design guidelines, manuals, handbooks, and lessons learned from various pilot projects for CDOT, described next and illustrated schematically:



PILOTS TO PROGRAMS

The City of Chicago has played an active role in project-specific mitigation efforts including the award winning Green Alley program and Sustainable Streets program, that transformed the success of pilot projects into an effective program. Projects within these programs are redefining infrastructure in an urban environment by integrating Complete Streets and sustainable design best practices to achieve increased environmental performance from investments in transportation infrastructure.

This section presents successful projects from that program, featuring the environmental elements.

Pilsen Sustainable Street Project

The City of Chicago's commitment to ecological principles is demonstrated through the Pilsen Sustainable Street Project which, funded in part through the Federal Highway Administration's (FHWA) **Eco-Logical** Program, has received quantifiable results by setting aggressive sustainability goals in eight performance areas such as stormwater material reuse, management, energy reduction, and placemaking. The project demonstrates a full range of sustainable design techniques that improve the urban ecosystem, promote economic development, increase the safety and usability of streets for all users, and build healthy communities. It demonstrates both mitigation and adaptation strategies by reducing its carbon footprint and integrating technologies that allow the infrastructure to address and adapt to climate change.

This recently completed project consisted of streetscape improvements for Cermak Road (22nd Street) and Blue Island Avenue. Located on Cermak Road between Halsted Street and Ashland Avenue, and Blue Island Avenue between Ashland Avenue and Wolcott Avenue. this 1.5-mile long pilot project demonstrates a full range of sustainable design techniques that improve the urban ecosystem, promote economic development, increase the safety and usability of streets for all users, and build healthy communities. This project represents the first time a comprehensive set of environmental performance goals have been integrated into a Chicago roadway project. It creates a new paradigm for infrastructure in the 21st century and helps to demonstrate how a quarter of the city's land area and infrastructure can be revitalized to address ongoing environmental issues while improving performance.



Sustainability Highlights include:

- Environmental goals:
 - Recycled Content: The project sought to recycle at least 90 percent of construction waste based on LEED
 for New Construction criteria. In addition, the project required that a minimum of 10 percent of the total
 materials value should be from post-consumer recycled content.
 - Energy Efficiency: The project sought to reduce energy use by a minimum of 40 percent below a typical streetscape baseline and required the use of reflective surfaces on roads/sidewalks and dark sky-friendly fixtures. To minimize transportation energy, a minimum of 40 percent of total materials was required to be extracted, harvested, recovered, and/or manufactured within 500 miles of the project site.
 - Stormwater Management: The project sought to divert 80 percent of the typical average annual rainfall and at least 2/3 of rainwater falling within the catchment area into stormwater best management practices.
 - Urban Heat Island Mitigation: The project sought to reduce ambient summer temperatures on streets and sidewalks through the use of high albedo pavements, roadway coatings, landscaping, and permeable pavements. The use of ultra-low sulfur diesel and the enforcement of the city's anti-idling policy were required.
 - Active and Public Transportation: The project improved bus stops with signage, shelters and lighting and,
 where possible, promoted cycling with a new bike lane and improved pedestrian mobility with accessible
 sidewalks, reduced crossing distances, and a pedestrian refuge island.
 - Water Efficiency: The project required the elimination of potable water for irrigation and specified native
 or climate-adapted drought-tolerant plants for all landscape material. It used harvested rain water to
 create a stormwater feature in a public plaza.
 - Education: The project provided public outreach materials and a self-guided tour brochure to highlight innovative, sustainable design features of the streetscape. The project helped create two new plazas that celebrate community, provide gathering space, and allow for interaction and observation of people and the natural world.
 - Monitoring: The project was required to model stormwater best management practices (BMPs) in Infoworks
 to analyze results and refine the design. In addition, stormwater BMPs were monitored to ensure predicted
 performance and determine maintenance practices.





- Technology Innovation: Use of photocatalytic cement to help maintain a high albedo and improve air quality by filtering out smog-precursor particles.
- Process Innovation: One process innovation included incorporating environmental and social goals into the project early in design, as well as modeling stormwater BMPs using Department of Water Management resource management software.
- Market Change: New markets were developed through area suppliers, including concrete
 with 30 percent recycled content, permeable pavers with a smog-eating photocatalytic
 cement surface, and asphalt with reclaimed asphalt shingles, ground tire rubber, slag,
 and reclaimed pavements made using warm-mix technology. While these products were
 developed for this project, they were quickly integrated into the manufacturer's product
 lines, developing whole new markets.
- How It Creates Jobs: By introducing new products and services into the construction market, this project reinforced green construction jobs. In addition, the Political Economy Research Institute has found that pedestrian and bicycling infrastructure, such as that installed in the Pilsen Sustainable Street Project, creates 11.4 jobs for every \$1 million invested—46 percent more than car-only road projects.
- Return On Investment: The results of the sustainable return on investment analysis carried out for Cermak/Blue Island have shown that for every dollar spent, there was more than a dollar returned to the Chicago economy. The bids for the project came in under the anticipated cost and 21 percent less per block than the average cost of the 10 other similar projects bid at the same time, signaling some market readiness for integrating innovative sustainability practices into business as usual, and their ability to save upfront capital costs as well as long term life cycle costs.

130th St. and Torrence Avenue Realignment and Grade Separation


Sustainability Highlights include:

- Treatment of stormwater in a self-sustained vegetated treatment pond, where the sediment and debris are trapped in the pond and clean water is then slowly discharged through a bio-swale into the Calumet River. Previous conditions had stormwater directly discharging into the river.
- Replacement of concrete medians with landscaped medians in additional to several other areas where pavement was replaced with understory landscaping and trees, thereby increasing the green space and the number of trees in the project.
- The 9,000 feet of retaining walls have vines growing along them, increasing the volume of vegetation in the project.
- The two grade-separations substantially reduce vehicle idle time, resulting in substantial reduction in emissions and time savings for travelers.
- The realigned streets reduce the number of traffic signals and allow the traffic to flow more smoothly, resulting in air quality emissions reductions.
- All the new traffic signals use LEDs, substantially saving energy.



Pedestrian Bridge at 35th Street

A new pedestrian bridge will be constructed at 35th Street over Lake Shore Drive and rail lines. This will provide a more accessible and pedestrian friendly connection to the park for the neighborhood. The existing truss bridge and deteriorating access will be replaced with a cable stay structure, and will tie into a new streetscape in the neighborhood. The streetscape will facilitate pedestrian and cycling access and will also include infiltration planters and rain gardens. As it is constructed, the project will be able to remove and recycle existing asphalt, and incorporate new vegetation and trees, improving stormwater management.



Green Alleys

Many of the innovations in permeable and cool pavement as well as lighting requirements piloted in the Green Alleys' program and documented in the Green Alleys' handbook have been incorporated into the Sustainable Urban Infrastructure guidelines.



Sustainability Highlights include:

- Environmental Goals: Infiltrate stormwater to minimize basement flooding; reduce light pollution; increase recycled content in pavement materials; and employ cool pavement strategies to minimize the urban heat island effect.
- Technology Innovation: Create porous concrete and asphalt with ground tire rubber.
- Process Innovation: Monitor and work with maintenance crews to develop maintenance protocols to achieve long-term performance and work with contractors to develop installation methods.
- Market Change: Create new market for permeable pavements that previously did not exist; expand the use of recycled aggregates, slag and ground tire rubber; and help drive contractor training, leading to competitive pricing of permeable solutions and a trained vendor pool.
- How It Creates Jobs: Create new product markets such as new divisions oriented around permeable pavements; create new contractor specialties; increase demand for recycling market; spur innovation in pavement design leading to the birth of several "green" mix designs across several agencies.
- Return On Investment: Reduce basement flooding, minimizing private spending on clean up and damage; eliminate alley flooding, increasing roadway function and life span, thereby reducing life-cycle costs; reduce or make cost neutral first costs by eliminating or greatly reducing the amount of sewer infrastructure.



1.2 DOCUMENT DEVELOPMENT

HOW TO NAVIGATE THE DOCUMENT

This document is composed of two distinct parts: Volume 1 and Volume 2.

Volume 1 lays out an understanding of how Chicago's infrastructure serves multiple objectives. At the highest level, it explains the context of Chicago's infrastructure, provides explicit sustainability goals, how the effort works in harmony with other city efforts, and how to pull sustainable ideas together into a coherent, effective project. Volume 1 details the categories of sustainability issues infrastructure can address, the prioritized objectives projects should work to achieve, and requirements that set a baseline for advancing each type of infrastructure project. Volume 1 lays out the implementation of these new requirements, and explains the matrices and worksheets that guide project managers through the selection of the requirements that are appropriate for their project. It also describes the advances of policies that are necessary to fully implement sustainable infrastructure, and illustrates how different strategies come together, complementing one another.

Volume 2 comprises specific strategies, references, and resources that are identified to help project managers, resident engineers, and interested parties accomplish the set of requirements detailed in Volume 1. Volume 2 also contains implementation matrices that lay out activities other agencies will carry out. Volume 2 will require yearly review and is subject to revision as best practices are revised and refined.

COORDINATION

Implementation of this document requires new and enriched coordination among divisions and sections of CDOT, as well as between sister agencies and other city, regional, state, and federal infrastructure departments and agencies. Sustainable urban infrastructure requires that systems think and look for synergies both between various stakeholders and within a project.

WHO IS THE AUDIENCE?

This document is intended to be a reference for anyone in the city and the region interested in advancing the design and performance of their infrastructure investments, but is specifically directed to CDOT, with the goal of integrating sustainable best practices and ecological services into all of its capital projects and maintenance efforts. It is also directed at other agencies, utilities, and departments carrying out infrastructure work in the public way. Particular audiences in mind during its development include the following:

- CDOT staff
- Consultants
- Other city infrastructure departments
- Chicago sister agencies
- Utilities
- Federal / state / county transportation departments and agencies
- Private developers
- City officials
- · City residents

HOW WILL CDOT MEASURE PROGRESS?

Keeping track of innovation, collaboration, and development of best practice; incorporating new practices into projects; including contract language concerning new practices; executing new practices in design and construction; and revising maintenance practices requires a tracking mechanism. This document suggests two checklists for CDOT managers:

- A checklist to document the consideration of sustainable urban infrastructure categories and objectives.
- A whole-life project checklist that moves with the project from planning and Request for Proposal (RFP) development, through design, construction, and maintenance.

In addition, this document sets performance metrics for each strategy to allow for consistent benchmarks and ease of data collection. In turn, these metrics feed into the city's larger sustainable goals set forth in Sustainable Chicago 2015 and the Chicago Climate Action Plan.

It also recommends a series of ongoing committees to track new best practices, further develop and refine implementation processes, determine ways to track and maintain data, and ensure policy implementation.

HOW DOES ENVIRONMENTAL DATA DRIVE THIS PROCESS?

engineering and Civil urban design incorporates information into project conception and design. Part of the purpose of this document is to illustrate how and when types of environmental data should inform and enhance the planning, design, construction, and maintenance of projects. This document considers how managers obtain and use soil, climate, land use, and other data and mapping to best inform project design. In addition, this document emphasizes enhancing ongoing creating new data sets through feedback from design, construction, commissioning, and maintenance.

HOW WAS THIS DOCUMENT DEVELOPED?

This document was produced through workshops and discussions with CDOT project managers and City of Chicago agencies as well as representatives from outside agencies, non-profits, industry, and community groups who met as a task force, or who participated as part of a group of stakeholders or at public meetings and industry presentations.

Best practices from various sustainable rating systems, similar documents from peer cities, and knowledge gleaned from CDOT's own innovative pilot projects was assimilated



into a 5-year implementation plan to fully incorporate sustainable best practices into all aspects of planning, design, construction, and maintenance of transportation infrastructure projects and work in the public right-of-way. It reflects and captures the current state of practice to establish a benchmark for all projects to implement in 2013 and to be improved upon over the next 5 years, with specific goals for 2015 and 2018. In addition, it presents policies that will further enhance sustainability but that will need time and more research to effectively implement.

PROCESS ROLL-OUT

The requirements and policies will be implemented over a 5-year horizon. They will evolve, turning policies into initiatives and increasing the intensity of the requirements. The following is the 5-year plan to implement these ideas and gradually evolve "business as usual":

2013-2014

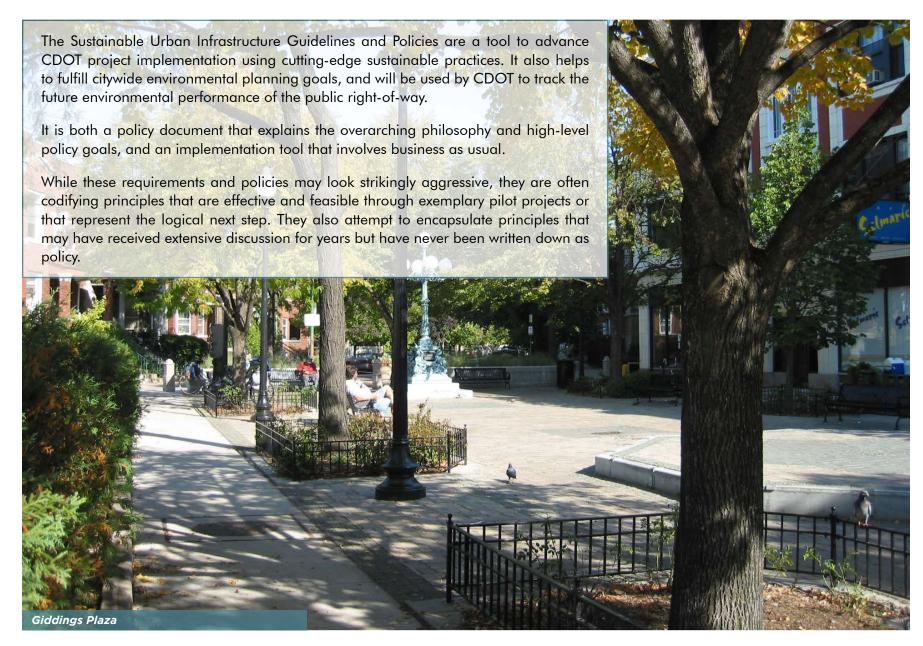
- Roll-out implementation
- Incorporate requirements into all new RFPs
- Review case studies of applications and performance data
- Refine requirements based on pilot applications to CDOT projects
- Pilot sustainability valuation and apply lessons learned
- Institute committees to ensure implementation and continue to refine and define process, performance metrics, specifications, detail data, and RFP language

2015

- Apply refined requirements, or intensify requirements
- Achieve mid-term policy goals
- Apply sustainability valuation for major projects
- Incorporate findings from committees as appropriate
- Review type and role of committees to determine if changes need to be made

2018

- Apply refined requirements
- Intensify appropriate requirements
- Achieve longer-term policy goals
- Review requirements and policies to determine ongoing viability or need for improvement and new initiatives
- Develop new policies as appropriate for next 5-year horizon
- Investigate the need to publish new edition





2.0 PRIORITIES + POLICIES

2.1	Sustainable Intrastructure Pertormance Standards	32

34 2.2 Environmental Categories, Objectives, Requirements, Organization

Categories and Objectives

Requirements

Water W

EN Energy

EC Economics

MW Materials + Waste

Climate + Air Quality CA

Beauty + Community BC

UE Urban Ecology

CM Commissioning

2.1 SUSTAINABLE INFRASTRUCTURE PERFORMANCE STANDARDS


Why not a rating system?

An important first step in developing the Sustainable Urban Infrastructure Guidelines and Policies involved the review of state, national, and international best practices in the area of sustainability assessment or rating systems. Rating systems provide useful benchmarks to express industry standards of what constitutes a sustainable project and help establish standards for quantifying benefits; when appropriate, this document incorporates best practices that have arisen from these systems.

Current rating systems range from roadwayspecific to encompassing all aspects of infrastructure projects (from site design to building focused). They outline requirements with a number of optional points to obtain an overall environmental "score" for the project. Many rating systems for infrastructure are still emerging, and while they help communicate what has occurred on a project and its success, this is true only if the value of the rating system is clear and established to a broad audience. Furthermore, these rating systems often require specific training and self-direction on the part of the project team to successfully implement and are not tailored to unique local conditions and regional climates.

To counter some of the limitations of rating systems, cities throughout the U.S. have guidelines and requirements adopted for infrastructure that reflect their specific environmental and social circumstances. This approach takes some of the guesswork out of what targets a project should aim toward, and can enable clearer signals to consulting engineers, contractors, and materials producers and suppliers. These guidelines and requirements take advantage of leadership stemming from successful Chicago pilot projects and spread success and best practices throughout CDOT's projects, as well as to other agencies and city departments. The City of Chicago may elect to have projects meet a specific rating system at some future point, as there is nothing in this document that precludes the use of any rating system. Rather, it refines a range of systems to the specific needs of the city and the region.

For the purposes of this document, CDOT's objectives focused on transportation infrastructure, not just roads—a 5-year plan to quickly and meaningfully ramp up efforts to focus on where CDOT started (specific to the city's and region's unique environmental issues), to tailor CDOT project types and other's doing work in the public way, and to provide specific guidance to project managers and other implementers.





Range of Projects and Implementation Mechanisms

These guidelines apply to small- and large-scale projects so that every project that CDOT carries out can achieve a relevant sustainability impact. The method to winnow the entire set of requirements down to a given project is detailed in the implementation section. The application of requirements to projects was reviewed and refined by the task force.

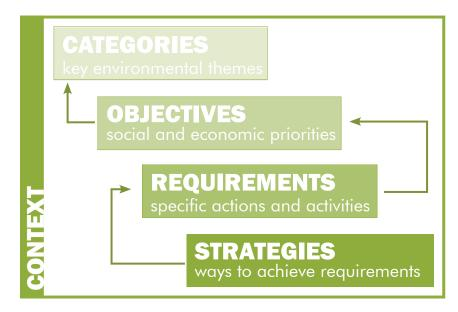
Prescriptive or Performance?

These guidelines contain both prescriptive and performance requirements because CDOT engages in a range of routine infrastructure rehabilitation and maintenance, competitively bid projects, and standing term contracts. For projects where a range of circumstances affect design, performance criteria enable designers to work creatively toward solutions. For standard projects, where CDOT applies a consistent specification or construction methodology, prescriptive requirements provide clarity to project designers and the construction market.

2.2 ENVIRONMENTAL CATEGORIES, OBJECTIVES, REQUIREMENTS, ORGANIZATION

The design of Chicago's right-of-way has a significant impact on the livability of the city as well as the health, safety, and welfare of its citizens. The public right-of-way, which mostly comprises streets and alleys, is a large part of the public realm and provides substantial open space, including view corridors and green space. This chapter contains a collection of sustainability priority categories, or themes, that apply to infrastructure planning, design, and construction, and points the way for new policies.

The categories, objectives, and requirements detailed in this section provide the user with sustainability options where they are not precluded by regulation and steer the user toward selections of practices that have the optimal sustainability impacts for the type of project and the region. They organize ecological services around transportation infrastructure and provide clear direction on what sustainable objectives are to be addressed, and specific requirements and policies to be implemented.



CATEGORIES

The categories are environmental themes that are fundamental to CDOT's understanding of sustainable urban infrastructure and street design. These categories were developed through a review of national and international best practices and CDOT's own experience. This collection was then filtered through an understanding of the specific needs and vision for Chicago, and the role of this document as part of a tri-partite with complete streets and placemaking guidelines. The resulting eight categories are the broad initiatives that organize the specific environmental objectives of CDOT and the city, as well as form the organizational backbone of this document

OBJECTIVES

The objectives reflect the environmental imperatives and social and economic priorities of each category. They are prioritized based on Chicago regional and city-specific context. They are the goals and purpose of the requirements and policies. Objectives help a project manager think through what is important in their specific project context. As a prioritized list, they direct a project manager to select solutions and strategies that achieve multiple objectives and result in the most impact.

REQUIREMENTS AND POLICIES

The requirements and policies are at the heart of this document and provide the road map to achieve the objectives and environmental benchmarks identified by CDOT and the city as a whole. These requirements take the objectives and link them with a specific, project-level actions or policies. Requirements provide an exact direction for the project manager to follow and are specific to different types of infrastructure projects. Not all requirements apply to all projects. This is made clear in the requirement matrices (Section 4), one for each category, which lists the different projects types and the requirements and policies that apply.

The policies themselves play a special role: They represent sustainability initiatives that do not necessarily require a specific metric, or an idea that requires further investigation before a requirement can be developed. The policies are a road map for innovation. Finally, both the policies and requirements are organized around a 5-year horizon with early adoption in 2013, with many initiatives ramping up or coming online in 2015 and 2018

STRATEGIES AND BEST PRACTICES

The selected strategies help project teams think through and select methods, calculations, and procedures to achieve the requirements. The strategies demonstrate various ways to implement the requirements and achieve the objectives. They highlight the synergies between objectives and provide design considerations, best practices, and references. They also set specific performance metrics for each strategy as appropriate. They are located in Volume 2 to allow them to be updated independently and periodically.

CATEGORIES

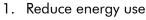
CATEGORIES **OBJECTIVES**

Water



- 1. Reduce basement and street flooding
- 2. Reduce combined sewer overflow (CSO) events and volumes
- Reduce potable water use
- Clean and direct stormwater to natural water bodies
- Reduce non-point source pollution to natural water bodies
- 6. Ensure erosion and sediment control

Energy



- 2. Use clean and renewable energy
- 3. Use the public right-of-way to generate and transmit renewable energy

Economics



- 1. Quantify the environmental value of infrastructure investment
- 2. Coordinate capital improvements with other city departments and agencies to maximize environmental benefits
- 3. Streamline utility coordination and installation to minimize environmental impact
- 4. Maximize implementation of adaptation strategies to ensure public health and safety and to protect the capital investment
- 5. Support Economic Development and Enhance property values
- 6. Support green collar job creation

Materials + Waste M+W



- 1. Maximize construction-waste reduction and recycling
- 2. Maximize the reuse of materials and the use of recycled materials
- 3. Minimize transport distance of materials and incentivize local and regional extraction and manufacture of materials
- 4. Support sustainable production practices

OBJECTIVES	CATEGORIES

- Reduce urban heat island effect C+A Climate + Air Quality Use low-emitting materials Promote alternative fuel use Reduce emissions related to construction activity 1. Implement the Complete Streets policies and Placemaking polices B+C Beauty + Community (in progress) 2. Create unique, quality spaces within the public right-of-way that reflect the local neighborhood 3. Educate and promote environmental awareness and the environmental benefits of the projects 4. Include stakeholder input in project decision making process 1. Create and support natural habitat **UE Urban Ecology** 2. Protect and restore natural habitat 3. Allow for interaction and observation of both people and the natural world
- 1. Maintain the site year round to ensure environmental benefits
- 2. Identify and develop design tools to predict performance
- 3. Evaluate, verify and document performance and update design tools

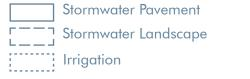
W WATER

OBJECTIVES

REQUIREMENTS

	W1	W2	W3	W4	W5	W6	W7	W8	W9	W10	W11	W12	W13	W14	W15
Reduce basement and street flooding	g-m-m				कृत्स्य स	1	g-stag				g-m-m				
Reduce (CSO) events and volumes	<u> </u>				<u> </u>		<u> </u>				<u> </u>	<u></u> -			
Reduce potable water use								[:::::		3					
Clean stormwater to natural water bodies															
Reduce non-point source pollution				E===1		THE STATE OF THE S	11(11)							E E E E E	
Ensure erosion and sediment control															

STRATEGY



Stormwater Pollution Plan

Soil Strategy

Tree Canopy

Site Vegetation





Water refers primarily to stormwater and how infrastructure projects should manage those stormwater flows in order to improve water quality in local water bodies, reduce flooding, and anticipate more frequent, intense storm events. This category also refers to water used for irrigation and the reduction of potable water use.

Water quality for the Chicago River is threatened by numerous sources, including point discharge from combined sewer overflows (CSOs) and urban runoff. CSOs degrade water quality in the Chicago River, which is being increasingly turned to as a place for recreation. Several pilot projects have demonstrated that reducing CSOs with green infrastructure is a feasible option, even in a densely populated and impervious urban area like Chicago.

The public right-of- way and infrastructure plays a crucial role in stormwater management in the city, since in most instances, streets convey stormwater directly into the combined sewer system. Using these streets, instead, to slow the flow, capture, and then recharge or discharge, provides the system with more time to manage storm events. All projects should target green infrastructure on the CSO and sewer-shed level as well as address localized flooding.

Sustainable solutions should intercept run-off on-site and either retain it or detain it to reduce peak flow. This is achieved by minimizing impermeable surfaces, increasing infiltration through recharging groundwater, conserving ecosystems, reducing the use of pipes, and increasing natural channels such as bioswales or infiltration gardens. In addition to managing peak storms and flood protection, the minor storms—because of their frequency and cumulative impacts make the largest contribution to total annual runoff volume and often carry heavy pollutant loads, and therefore have a large impact on water quality. Water quality is improved by reducing the possibility of CSO and by decreasing non-point source pollution.

Water is vital for establishing healthy, robust, long-lived street trees and plantings, which contribute to clean air and beautiful places. However, irrigation practices must observe the best available conservation technology so that potable water use is reduced. This goes hand in hand with stormwater BMPs, as the use of stormwater for irrigation can address both issues with a single strategy. When potable water is needed, it is important to use it wisely. Smart irrigation systems can allow CDOT personnel to shut off systems when they are not needed and supplement them during times of drought.

The five objectives for water have been prioritized so that the crucial goals to solving the regions stormwater challenges are emphasized on every possible project. Eliminating flooding basements and streets reduces costs, supports economic development, and helps ensure transportation access for all uses even during storms and emergency events. It reduces long-term fixed costs for conveying and cleaning stormwater and creates more beautiful environments while doing it, which support habitat and economic development.

These objectives and their associated requirements and policies are then translated physically as permeable pavements in roads, parkways that are bioswales, tree planters, rain-garden planters, landscaped medians, planted rainwater bumpouts, green alleys, and permeable walkways.

CODE	EFFECTIVE JULY 2013	EFFECTIVE JANUARY 2015	EFFECTIVE JANUARY 2018
Wla	made tributary to best practices as our right-of-way (ROW) shall be 0.9cfs/ac	all be used to control stormwater from all tlined in Volume 2 of this document. The cre for the 5-year event. The release rate e of the underdrain, limiting the amount a plume 2 of this document.	target release rate for the project's shall be met using a combination
	event to meet the target release rate.	spreadsheet shall be used to calculate the The required 5-year volume shall be postform the ROW and consider private pair in Volume 2 of this document.	provided without on-street storage.
	See Volume 2 of this document for sp	ecial treatment of this requirement in the (Central Business District
	See W5 for additional stormwater con	ntrol requirements	
W1b	Rate Control: Install green infrastruct implementation of BMP measures as i	ure to provide rate control to the maxim dentified in Volume II.	um extent practicable through the
W2	of this manual and shall be used to in- for infiltration and water loss through stormwater storage and inter-connec	able, green infrastructure systems shall be tercept runoff upstream of ROW catch bas evapotranspiration. Stormwater BMP's sh t individual BMP's to increase opportuniti m. No exclusive volume control storage i	sins to maximize the area available nall maximize lateral distribution of ies for infiltration and to minimize
W3	a waterway must conduct an assessm	ted within 1/4 mile of a waterbody or a s nent to determine feasibility of diverting th diverted to a waterway or separated storm red as part of the design of projects.	ne runoff to the waterway or storm

CODE **EFFECTIVE JANUARY 2013 EFFECTIVE JANUARY 2018 EFFECTIVE JANUARY 2015** Projects located within 1/8 miles of a waterbody or a separate storm sewer that drains to a waterway shall divert runoff to the waterway or separate storm sewer. In cases of overland overflow, erosion control must be considered as part W3 (cont) of the design of projects. Projects adjacent to a waterbody or a separate storm sewer shall discharge runoff to such outlets. This requirement may be waived in areas of the City where it has been shown that this requirement would exacerbate overbank flooding and not improve conditions in the combined sewer system. Water Quality Treatment: Discharges to a waterway, wetland, or separate storm sewer system draining to a waterway shall be designed to provide 80% removal of total suspended solids. (Generally applies to areas on the City of Chicago Outlet Capacity Release Rate maps designated as non-contributing area.) Projects utilizing stormwater landscapes and/or stormwater pavements meeting the rate and volume requirements may be assumed to meet this requirement W4 for the area served by these features. Where the soil map (See Figure 3-2 The 2013 requirements shall apply. in Chicago January 2012 Stormwater Project experience will be used to Manual) and/or borings indicate evaluate potential increases in the W5 sandy soils or where infiltration tests requirement. requirement. indicate soils with infiltration rates of

1.4 inches per hour or better, both volume control and rate control measures shall be implemented. The minimum volume control provided shall be 0.5 inches on

at-grade impervious surfaces. Rate control volume shall be provided per

requirement W1a.

The 2015 requirements shall apply. Project experience will be used to evaluate potential increases in the

CODE	EFFECTIVE JULY 2013 EFFECTIVE JANUARY 2015 EFFECTIVE JANUARY 2018
W6	A Stormwater Pollution Prevention Plan shall be prepared if the project involves soil disturbance, major reconstruct or grinding and resurfacing adjacent to proposed stormwater BMP's or water bodies and as required by Illinois E All existing stormwater features, including permeable paving and bioretention shall be protected from construction runoff and debris.
W7	Existing stormwater BMP's shall be protected during maintenance activities. All maintenance and repair work shall replace existing stormwater landscapes and stormwater paving in-kind. Infiltration rates and grades are to be repair or maintained to ensure function as originally designed and constructed. Required and appropriate measures shall taken to manage stormwater if work is being done on or at the BMP itself.
W8	Passive Irrigation: All landscape areas shall be designed with passive irrigation where possible (runoff shall be direct toward the landscape area to supplement rainfall and storage shall be provided below or adjacent to the root zone provide supplemental water through capillary action).
W9	Rainwater Reuse: When needed and where feasible, rainwater collection and reuse systems shall be evaluated supplement irrigation needs beyond rainfall and passive irrigation.
W10	Smart Irrigation Systems: If an irrigation system is required, the systems shall be controlled by smart irrigation technology that apply water based on soil moisture requirements.

CODE	EFFECTIVE JANUARY 2013 EFFECTIVE JANUARY 2015 EFFECTIVE JANUARY 2018
W11	Sustainable Backyards: CDOT will cross-promote Sustainable Backyards programs to encourage adoption of green infrastructure (GI) practices on adjacent residential properties. In partnership with the Sustainable Backyards program:
W12	 Reach up to 500,000 residents annually via advertisements and 2,500 via events Promote program at 20 partner events and hold 20 workshops annually Target adoption of GI on up to 50 nearby properties Hold up to 3 Green Training-the-Vendors workshops annually at the Chicago Center for Green Technology CDOT will provide training on how to design, construct and maintain stormwater BMP's. Develop educational programs for:
	 Contractors Resident Engineers Engineers Maintenance Personnel Utilities
W13	CDOT will encourage and promote the creative use of stormwater for fountains, public display, education and public art. Develop a requirement to incentivize these types of stormwater BMP's in future projects.
W14	Within sensitive areas as identified by the DWM sewer sensitivity model and mapping, CDOT will coordinate project planning and design with DWM to evaluate opportunities to enhance project performance to achieve shared objectives.
W15	CDOT will develop stormwater BMP mapping and a moratorium to ensure BMP protection and coordination within the ROW. This data will be used to facilitate interagency coordination and coordination of past, present, and future BMP designs to optimize system performance.

Policies

EN ENERGY													
OBJECTIVES	REQU	IREME	NTS										
	EN1	EN2	EN3	EN4	EN5	EN6	EN7	EN8	EN9	EN10	EN11	CA8	CA10
Reduce energy use													
Use clean and renewable energy													
Generate and transmit renewable energy													
STRATEGY	Lightin												
L_	Alterno	itive En	ergy Us	e									

Energy, and its heavy reliance on the use of fossil fuels, which create air quality and climate change impacts, refers both to the direct energy consumed by CDOT projects and the sourcing or siting of renewable energy facilities.

Lighting is the most significant direct consumer of electricity in the public right-of-way. Reduced energy use promotes a sustainable environment by reducing the consumption of non-renewable fuels and thus the release of carbon emissions. Light pollution is also reduced by the efficient use of street lighting that uses cut-off fixtures, which direct light downwards—where it is helpful—rather than in all directions.

These energy objectives translate into physical elements such as different light fixtures,a change in the color of light, solar panels, and wind turbines on stand-alone

lights, the incorporation of electricity fueling stations in parking lanes and beneath the pavement (such as a series of pipes and conveyances for district cooling and heating), and the use of street foundation as a geothermal field. The energy objectives also translate into smarter light fixtures that can let CDOT personnel know when they are not functioning properly, control luminance levels, and provide information about energy use. This not only helps reduce energy use, it reduces maintenance costs and improves safety by helping to ensure that lights are on when they need to be and off when they do not need to be on. Wind and solar light fixtures can be installed without expensive underground wiring systems and can operate even during power outages.



REQUIREMENTS ENERGY

CODE

EFFECTIVE JULY 2013

EFFECTIVE JANUARY 2015

EFFECTIVE JANUARY 2018

Light appearance: All lighting shall use white light and shall have a color temperature between 4000 and 4600 Kelvin with a color rendition index of 85 or greater.

Lighting Assembly: Bulb life shall be Lighting Assembly: Bulb life shall be equal to or greater than 30,000 hours for high intensity discharge (HID) or induction sources and 60,000 hours with a 10 year warranty for LED systems including driver.

equal to or greater than 40,000 hours for high intensity discharge (HID) or induction sources and 60,000 hours with a 10 year warranty for LED systems including driver.

Lighting Assembly: Bulb life shall be equal to or greater than 50,000 hours for high intensity discharge (HID) or induction sources and 60,000 hours with a 10 year warranty for LED systems including driver.

EN1

Brightness and Glare: Retrofitted and new arterial, viaduct, and alley Street lighting should be designed to meet the most recent edition of the recommended Illuminating Engineering Society (IES) minimum Lighting should meet quidelines. these minimums at 70% of max output to allow for flexibility in lighting levels due to community needs.

Brightness and Glare: Retrofitted and new arterial, viaduct, residential, and alley street lighting should be designed to meet the most recent edition of the recommended IES minimum guidelines. Lighting should meet these minimums at 70% of max output to allow for flexibility in lighting levels due to community needs.

EN₂

All new or retrofitted arterial lighting will be cut-off, including pedestrian, alley, and viaduct fixtures. All above ground CTA platforms to use full-cut off lighting.

All new or retrofitted arterial lighting including pedestrian, alley, viaduct and residential lighting will be cut-off. All above ground CTA platforms to use fullcut off lighting.

REQUIREMENTS ENERGY

CODE	EFFECTIVE JANUARY 2013 EFFECTIVE JANUARY 2015 EFFECTIVE JANUARY 2018
EN3	All new or retrofitted traffic signals, pedestrian countdown signals, and bike signals shall be light-emitting diode (LED
EN4	All new and replacement or retrofitted light fixtures (on poles installed within last 10 years) will be equipped with wi-fi smart grid technology capacity at the time of installation, replacement or retrofit. All new and replacement or retrofitted light fixtures (on poles installed within last 10 years) will be equipped with wi-fi smart grid technology at the time of installation, replacement or retrofit. Smart grid technology shall identify uniquing fixture whenever possible.
EN5	No light trespass shall be allowed into environmentally sensitive areas, as calculated in Volume 2. Light trespass should be limited to the values recommended in IES RP-33 Lighting for Exterior Environments or TM-11 Light Trespass Recommendations.
EN6	Use alternative energy source for bus stops, Intelligent Transportation Systems (ITS), and warning signs. Maximiz on-site renewable energy generation for energy needs. See Volume 2 for details on alternative energy source.
EN7	All CTA station light fixtures should be LED and should comply with CTA light levels as published in CTA guidelines.

REQUIREMENTS ENERGY

COL	EFFECTIVE JANUARY 2013	EFFECTIVE JANUARY 2015 EFFECTIVE JANUARY 2018
EN	· ·	an education/media campaign to explain the benefits of white light and reduced stures. This effort will be tied into efforts by the Chicago Center for Green
EN	CDOT will pilot the use of LED streetlight fixtures including pedestrian and viaduct lighting. CDOT will work with advocacy organizations to do an economic analysis to match our technical analysis.	CDOT will create and implement a plan to upgrade and retrofit City street lighting to dramatically reduce energy use compared to 2012 baseline and use infrastructure trust to help fund through energy and maintenance savings based on data gathered between 2013 and 2015. Energy savings must achieve minimum of 35% energy savings, special consideration should be given to fixtures that achieve more savings while meeting IES standards for roadway areas.
	CDOT will inventory all existing fixtures and update atlas, establish inventory management process.	
EN	10	CDOT will issue an RFP for a comprehensive, open platform, wi-fi smart technology platform. Smart controllers should include remote dim/bright, individual reporting of fixtures & lumen output, wattage, voltage, and amperage. (System must address other systems besides lighting, including but not limited to security and irrigation)
EN1	11	CDOT will develop and introduce legislation to permit district heating and cooling within the public right-of-way

Policies

48

EC ECONOMICS												
OBJECTIVES	REQU	REME	NTS									
	EC1	EC2	EC3	EC4	EC5	EC6	EC7	UE4	UE7	UE12	CM3	CM5
Quantify the environmental value of investment												
Maximize environmental benefits												
Streamline utilities to minimize environmental impact												
Ensure public health and safety to protect investment												
Enhance property values and economic development												
Support green collar job creation												
STRATEGY	Sustain	ability V	aluatior	1								

CATEGORY

The economy (and economic development) is one of the classic trio (economics, society, environment) that comprise sustainability. Considering the whole-life cost and complete economic impact of actions should be reflexive when long-term infrastructure investments are considered. Economics covers activities such as coordination of projects to achieve economies of scale and avoid re-work, as well as the quantification of environmental and social benefits-sometimes referred to as externalities—so that the full value of a project can be expressed. For the purposes of these guidelines, climate adaptation

strategies are noted under economics, given the importance of resiliency to ensure public health and safety as well as to protect capital investment.

Tree Canopy Site Vegetation

These objectives are not necessarily physical components of the project, though the analysis behind many of them will inform design choices. Quantification of environmental value is the top priority, due to the need to consider full life-cycle costs and the full range of benefits provided when considering infrastructure investments. The cheapest solution is not always the best economic value.



REQUIREMENTS ECONOMICS

CODE	EFFECTIVE JULY 2013 EFFECTIVE JANUARY 2015 EFFECTIVE JANUARY 2018						
EC1	Conduct a Sustainability Valuation analysis for a pilot project in conjunction with a Value Engineering (VE) study per FHWA requirements Perform and maximize a sustainability cost-benefit analysis for all bridge projects over \$20M that perform a Value Engineering (VE) study and roadway projects over \$25M that perform VE study						
EC2	Identify and review current and future projects with the Office of Underground Coordination (OUC) and the Infrastructure management Conflict Resolution database, the Department of Housing and Economic Development (DHED), and the Public Building Commission to identify potential synergies and/or construction conflicts						
EC3	Collect and provide individual project data in accordance with CDOT environmental performance measures (as referenced in various strategies)						
EC4	Establish a plan for implementation of shared utilities trenches within public ROW						
EC5	Establish a plan for implementation of shared utilities trenches within public ROW Support economic development efforts near the project through consultation with surrounding residents and business owners						
EC5	Progressively update CDOT term contracts to incorporate sustainable vendor requirements and sustainability elements						
	CDOT will partner with Greencorps Chicago to train workers and fill job opportunities with city residents						
EC6	 Improve public safety by training and employing individuals with barriers to employment through CDOT's Greencorps Chicago program 						
	 Identify other opportunities for training and employment within CDOT and with CDOT contractors for Greencorps Chicago graduates 						
EC7	By 2018, develop a sustainable cost-benefit analysis tool for CDOT projects to facilitate value planning.						

MW MATERIALS AND WASTE	
OBJECTIVES	REQUIREMENTS
	MW1 MW2 MW3 MW4 MW5 MW6 MW7 MW8 MW9 MW10 MW11 MW12 MW13 MW14 MW15
Maximize waste reduction and recycling	
Maximize the recycled content of materia	ıls <u> </u>
Incentivize local materials	
Support sustainable production practices	
STRATEGY	Waste Management and Reduction
<u>-</u>	Recycled Materials
<u></u>	Cool Pavement
· · ·	Transport Distance
<u></u>	Warm Mix Asphalt



Materials and waste address the type of materials also address the use of local materials selected in design to be used on projects and how all materials are dealt with during construction.

Materials also address the use of local materials and the environmental impact of their transportation to the project site.

Materials that are manufactured and

Material recycling conserves natural resources and reduces landfill waste. Material recycling is another area of sustainability that can be incorporated into almost every project by means of two specific methods. The first method requires that contractors either reuse or recycle a significant amount of demolition materials. These materials then can be reutilized for roadway reconstruction or sent to recycling facilities for reuse, rather than extracting and hauling virgin materials. The second method utilizes recycled materials or industrial by-products in specified items and materials. This is especially pertinent for pavement mixes and aggregates. Asphalt pavements can greatly reduce their carbon footprint and cost by using ground tire rubber, asphalt shingles, and reclaimed asphalt pavement to offset the use of virgin binder. Concrete can greatly reduce its carbon footprint and cost by using cement replacements such as ground gas-furnace slag, fly ash, or limestone. Concrete can also contain recycled wash water, and both asphalt and concrete can contain recycled aggregates.

Materials also address the use of local materials and the environmental impact of their transportation to the project site. Materials that are manufactured and extracted within a limited distance from the project site reduce emissions, support the local and regional economy and often reduce costs.

The urban heat island effect is becoming an increasing problem in large cities during summer months. This phenomenon is the inflation of hot temperatures in cities when compared with surrounding rural and suburban areas and is caused by the builtup environment and concentration of human activities. Material choice in pavements can have an impact on the urban heat island effect. By using more-reflective pavement permeable pavements, surfaces. increased landscaping coverage these "cool pavement strategies" can benefit air quality and energy consumption (through decreased air conditioning needs) and can enhance human health and comfort.

When these objectives take physical form, they do not look remarkably different from current projects; however, their design and production can be significantly different. This can affect testing, quality control, and installation methods, but should not reduce performance requirements.

REQUIREMENTS MATERIALS + WASTE

CODE	EFFECTIVE JULY 2013	EFFECTIVE JANUARY 2015	EFFECTIVE JANUARY 2018
MW1	Projects shall divert 50% construction and demolition waste, as calculated in Volume 2, from landfills.	Projects shall divert 65% construction and demolition waste, as calculated in Volume 2, from landfills.	Projects shall divert 75% construction and demolition waste, as calculated in Volume 2, from landfills.
MW2a	20% of the total materials value, for projects over \$5M, shall be from recycled materials, as calculated in Volume 2.	20% of the total materials value, for projects over \$3M, shall be from recycled materials, as calculated in Volume 2.	20% of the total materials value, for projects over \$1M, shall be from recycled materials, as calculated in Volume 2.
MW2b	Projects under \$5M shall specify materials so that 10% of the total materials value is from recycled content as calculated in Volume 2.	Projects under \$3M shall specify materials so that 10% of the total materials value is from recycled content as calculated in Volume 2.	Projects under \$1M shall specify materials so that 10% of the total materials value is from recycled content as calculated in Volume 2.
MW3	When asphalt is used a minimum asphalt binder replacement of 20% is required.	When asphalt is used a minimum asphalt binder replacement of 30% is required.	When asphalt is used a minimum asphalt binder replacement of 40% is required.
MW4	When concrete is used a minimum of 20% total recycled content by weight is required. A minimum of 10% of the cementicious materials by weight should be from recycled content and/or ground limestone.	When concrete is used a minimum of 30% total recycled content by weight is required. A minimum of 15% of the cementicious materials by weight should be from recycled content and/or ground limestone.	When concrete is used a minimum of 40% total recycled content by weight is required. A minimum of 30% of the cementicious materials by weight should be from recycled content and/or ground limestone.
MW5	Develop a waste management plan th	nat diverts waste from landfills.	
MW6	Maximize use of cool pavement strategies within project area.	Implement and maximize the use of at least one cool pavement strategy within project area.	Implement and maximize the use of at least two cool pavement strategies within project area.

REQUIREMENTS MATERIALS + WASTE

CODE	EFFECTIVE JANUARY 2013	EFFECTIVE JANUARY 2015	EFFECTIVE JANUARY 2018	_		
MW7	When concrete is used, a minimum ini	When concrete is used, a minimum initial albedo of 0.3 is required, with a minimum albedo of 0.2 after 1 year.				
MW8	Reduce the mixing temperature of all hot mix asphalt to 330 degrees F.	Reduce the mixing temperature of all hot mix asphalt to 310 degrees F.	Reduce the mixing temperature of all hot mix asphalt to 290 degrees F.			
MW9		A minimum albedo of 0.3 is required for a minimum of 100% of non-roadway pavement surface by area or use a porous pavement for a minimum of 25% of non-roadway pavement surface.	A minimum albedo of 0.3 is required for a minimum of 100% of non-roadway pavement surface by area or use a porous pavement for a minimum of 50% of non-roadway pavement surface.			
MW10	Require the use of low and non-volatil sealants, adhesives, coatings, etc.	Eliminate the use of volatile organic compounds (VOC's) in paints, sealants, adhesives, coatings, etc.				
MW11	15% of projects total materials value must be manufactured and extracted from within distance of the project site as specified in Volume 2.	30% of projects total materials value must be manufactured and extracted from within distance of the project site as specified in Volume 2.				
MW12	Investigate and develop a policy for use of ternary mixes in non high performance concretes (HPC).					
MW13	CDOT will consider climate change adaptation in the selection of materials.					
MW14	Incorporate materials requirement into term, commodity and JOC contracts used by CDOT.					
MW15	Work with IDOT to continually pilot ne	w materials and techniques and incorpor	ate into IDOT standard specifications.			

Policies

Warm Mix Asphalt



Climate and air quality requirements primarily cover construction activities that improve air quality and reduce GHG emissions. They also address the vehicles that use the roads and how the design and maintenance of transportation infrastructure can greatly reduce emissions.

Studies have shown that construction activity has a significant carbon footprint and can greatly decrease air quality in the immediate surroundings. Reducing idling, requiring equipment and fleets that reduce exhaust pollutants, and using alternative fuels and can greatly improve air quality and reduce fossil fuel use. Paying attention to where equipment is staged, shortening construction duration, and taking measures to control dust also have a big impact on localized air quality. Often these objectives can be achieved without changing the design, but can be achieved through careful planning and forethought before and during construction.

Furthermore, while how we design, build, and maintain transportation infrastructure has a significant impact on the environment, the vehicles that use them have an even more significant impact. Using synchronized traffic signals to keep vehicles moving at consistent target speeds and performing regular maintenance to ensure smooth pavements can greatly improve the fuel efficiency of vehicles. Encouraging public transportation and other modes of transportation that do not rely on fossil fuels also reduces carbon emissions and traffic congestion, and supports healthy lifestyles. Robust pedestrian, bicycle, rail, and public transit infrastructure provide low- to no-carbon emission transportation choices. Transit demand management policies and access to real-time traffic and transit information allows users to make informed transportation decisions.

REQUIREMENTS CLIMATE + AIR QUALITY

CODE	EFFECTIVE JULY 2013 EFFECTIVE JANUARY 2015 EFFECTIVE JANUARY 2018						
CA1	Require ultra-low sulfur diesel and enforce a 3-minute anti-idling ordinance during construction						
CA2	Effective January 2014: Pre-1998 Effective January 2017: Pre-1998 trucks and Pre-Tier 1 non-road equipment prohibited if not retrofit. Clean Fleet Score of 2.1 required. Effective January 2017: Pre-1998 trucks Effective January 2020: Pre-1998 trucks and Pre-Tier 1 non-road equipment prohibited if not retrofit. Clean Fleet Score of 4.0 required.						
CA3	Alternative Fuel Vehicles: Consider potential opportunities to integrate alternative fuel vehicle fueling or charging stations at sites.						
CA4	Deconstruction vs. Demolition: Promote deconstruction over demolition where feasible.						
CA5	Truck Staging Areas & Equipment Site Placement Designated construction vehicle staging areas shall be identified in locations that are away from any building's air ventilation intake system and subject to City's idling reduction ordinance. Vehicles and equipment on site shall be located away from building air intake systems as best as possible.						
	in locations that are away from any building's air ventilation intake system and subject to City's idling reduction ordinance. Vehicles and equipment on site shall be located away from building air intake systems as best as possible.						
CA6							
CA6 CA7	ordinance. Vehicles and equipment on site shall be located away from building air intake systems as best as possible.						

REQUIREMENTS CLIMATE + AIR QUALITY

CODE	EFFECTIVE JULY 2013 EFFECTIVE JANUARY 2015 EFFECTIVE JANUARY 2018									
CA9	Pavement Restoration: Maintenance protocols and utility restoration should ensure smooth and even pavement surfaces to reduce rolling resistance of vehicles, control noise, and increase safety.									
CA10	Traffic management plans shall be designed to minimize traffic congestion and vehicle idling and reduce construction schedules to the extent possible while minimizing impacts to local businesses and the community.									
CA11	Work with the Department of Fleet and Facility Management (2FM) to develop ways to green CDOT's heavy vehicle fleet.									
CA12	Work with city procurement and sister departments to incentivize use of alternative fuels in construction vehicles and pilot enforcement in 2015.									
CA13	Support Public Transportation infrastructure and use through the inclusion of bus rapid transit infrastructure, improvements in seating and protection at bus stops, connections between bus, bike and rail and improved and new train stations.									
CA14	Advocate for and support CREATE projects and policies.									
CA15	Develop and launch a regional Transportation Demand Management Program to reduce single occupancy vehicle trips region-wide. Implement employer based, neighborhood based and consumer based tools and strategies that reduce traffic congestion and improve air quality.									

BC BEAUTY AND COMMUNITOBJECTIVES		REQU	JIREI	MENT	'S												
		BC1	BC2	BC3	BC4	BC5	BC6	BC7	BC8	BC9	BC10	BC11	BC12	W11	W12	UE1	UE5
Implement the Complete Streets police	cies																
Create unique and quality spaces				(CEO)		C							(CEE)				
Promote environmental awareness																	
Include stakeholder input																	
STRATEGY		Noise Educa Stakel Tree C Site Ve	tion C nolder	Outred r Invol	ach	nt Pla	n										



Educating the public about the sustainable strategies used on a project is often at the heart of its success. Sustainable solutions. design, and construction methods may not be obvious or understood by the public. For a project to include new technologies and ideas that support and protect the environment, community support may be required. People cannot expect to support or maintain what they do not understand; therefore, educating the public, local community groups, and users is critical for project success. Public meetings, flyers, tours, exhibits, and project signs enhance how the community supports changes to the built environment. It is critical that these strategies and others are implemented throughout the life of a project. It is also important to educate designers, resident engineers, contractors, and maintenance personnel so that they, too, understand the importance of environmental best practices and why and how they can best be implemented to ensure that the goals and objectives of this document are met.

Furthermore, the public right-of-way represents over 70 percent of the publicly owned open space in the city and is a part of the everyday experience of its citizens. Its beauty and sense of place is therefore fundamental to creating a high quality of life for those that live, work, and play in the city. Beauty is not just a nice extra, it is

fundamental to creating a sustainable city. It is one of the key elements that attracts and retains citizens as well as businesses, leading to healthy communities and economies. Creating complete streets with a strong sense of place that support and protect the environment is part of this equation. Incorporating landscaping, art, community identity and programming is also important.

It is also important to look beyond the public right-of-way and at the community as a whole. There are many environmental best management practices that can be implemented by homeowners, businesses, and institutions that expand the impact of improvements made in the public way. CDOT administers several programs, including the Chicago Conservation Core and Sustainable Backyards program that support these initiatives. Just as critical is project coordination with adjacent public or private development. This can lead to efficient use of resources, opportunities for greater environmental impact and development of open space.

These objectives are demonstrated in the quality of the elements in projects, as well as through educational elements. Objectives speak to how the project is carried out, the process of delivery, and guide outreach during project delivery.

CODE	EFFECTIVE JULY 2013	EFFECTIVE JANUARY 2018						
BC1	Provide public education about environmental sustainability through outreach materials.							
BC2		For all projects over \$20M provide permanent on-site signage or other educational materials for sustainability. And for any project with stormwater Best Management Practices (BMP's) that will be maintained by the community, provide education on environmental function and maintenance.	For all projects over \$10M provide permanent onsite signage or other educational materials for sustainability. And for any project with stormwater Best Management Practices (BMP's) that will be maintained by the community, provide education on environmental function and maintenance.					
BC3	For projects over \$10M, design the project according to the principles of Context Sensitive Solutions (CSS).	For projects over \$5M, design the project according to the principles of CSS.						
BC4	Create a Stakeholder Involvement Plan.							
BC5	Partner with community groups to maxim of the public right of way.	nize environmental, Placemaking and Comple	ete Streets benefits and objectives outside					
BC6	Conduct an inventory of adjacent properties and the public right of way for potential to create additional and improved public spaces, and coordinate with relevant agencies on opportunities.							
BC7	For projects over \$3M, dedicate 1% of total budget (not to exceed \$200,000) to art or community identifiers, culture installations or programming. Federal contributions to the project will not be required to assign 1% to art.							
BC8	Create a construction noise mitigation pla	an for projects near identified sensitive rece	ptors.					
BC9	Follow Complete Streets and Placemakin	g guidelines.						

REQUIREMENTS BEAUTY + COMMUNITY

	CODE	EFFECTIVE JULY 2013 EFFECTIVE JANUARY 2015 EFFECTIVE JANUARY 2018							
	BC10	 Integrate SUIG training and education into offerings at Chicago Center for Green Technology (CCGT). Develop content for specialized SUIG Green Tech U programs. Hold at least 150 Green Tech U programs annually (including SUIG) both at CCGT and offsite. Create educational kiosk for display at CCGT. Hold annual program for resident engineer on BMPs installation at CCGT. 							
	BC11	Through project delivery, support community-based, volunteer-led events and trainings to promote the City's SUIG and other related environmental practices through the Chicago Conservation Corps (C3), sustainable backyards and other appropriate programs.							
Policies	BC12	Pilot the use of open graded pavement for noise reduction. Consider noise reduction strategies for Lake Shore Drive.							

UE URBAN ECOLOGY OBJECTIVES

REQUIREMENTS

Create and support natural habitat Protect and restore natural habitat Allow interaction and observation to nature <u>UE1 | UE2 | UE3 | UE4 | UE5 | UE6 | UE7 | UE8 | UE9 | UE10 | UE11 | EN2 | EN5 | W4 | W14 | MW6 | UE7 | UE8 | UE9 | UE10 | UE11 | EN2 | EN5 | W4 | W14 | MW6 | UE7 | UE8 | UE9 | UE10 | UE11 | EN2 | EN5 | W4 | W14 | MW6 | UE7 | UE8 | UE9 | UE10 | UE11 | EN2 | EN5 | W4 | W14 | MW6 | UE7 | UE8 | UE9 | UE10 | UE11 | EN2 | EN5 | W4 | W14 | MW6 | UE7 | UE8 | UE9 | UE10 | UE11 | EN2 | EN5 | UE9 | UE10 | UE11 | UE10 | UE11 | UE</u>

STRATEGY





Urban ecology refers to plant and tree selection and planting design, the soil that supports them, and creating healthy habitats that support a wide range of bio-diversity. Projects contribute to citywide goals for enriching the urban ecosystem.

Physically, on projects, these strategies will be apparent in the types of plants selected, the method and manner in which they are planted, and the positioning of planted areas within the infrastructure right-of-way. A thorough understanding of what constitutes urban ecology—and what the balance is among different types of plantings deployed in different areas throughout the city—is important. Infrastructure rights-of-way provide unique opportunities to create continuous areas of habitat or links between habitats that provide ecological services, beauty, and health to residents.

Urban ecology strategies provide multiple including filling co-benefits. in expanding the existing tree canopy and supporting existing habitat against changes in weather patterns. They support animal habitat and strive to improve unique habitats for both plants and animals. They are closely related to water and beauty and community requirements and strategies and support policies development and implemented by other departments, such as the Chicago Landscape Ordinance and Guidelines, the Calumet Plan, and the Chicago River Plan.

Requirements and policies are supported by existing initiatives such as the climate-ready roadway plant list, the Chicago Wildlife Green Infrastructure Plan and Chicago Conservation Corp.

CONCLUSION

REQUIREMENTS URBAN ECOLOGY

CODE	EFFECTIVE JANUARY 2013 EFFECTIVE JANUARY 2015 EFFECTIVE JANUARY 2018								
UE1	The project shall meet or exceed the tree count, removal, protection, canopy and other parkway planting requirements of the City of Chicago Landscape Ordinance and the Department of Forestry.								
UE2	Landscape areas shall be designed to maximize to the extent possible the acceptance stormwater runoff from adjacent surfaces within the ROW.								
UE3	The project shall provide adequate soil medium and soil volume for all landscape and tree planting zones per the City of Chicago Landscape Ordinance or in consultation with the Bureau of Forestry, and shall be designed to accommodate bioretention, maximize tree root zone, enhance soil fertility and microbial activity, and help meet stormwater infiltration and storage requirements.								
	All plant material specified shall be drought tolerant native or adapted species. No invasive species shall be used.								
UE4	 Where applicable, the combination of tree, understory, shrub and/or groundcover planting should consider bioregional plant community relationships as a guide for species selection. Select trees and other plants according to City of Chicago-approved recommendations: refer to existing recommended plant list(s). Preserve "special status" vegetation. Perform compatibility and PH test on existing soil to confirm suitability for selected plants. 								
	Preserve and/or establish appropriate vegetation on-site based on densities appropriate for the Chicago-area. Maximize continuous root-zone, planting area, and planting layers, including vertical vegetated surfaces, to the fullest extent possible.								
UE5	Protect and enhance the riparian zone and shoreline. Encourage and develop habitat in these areas whenever possible.								
UE6	Projects over \$3M with any degree of existing or proposed planting landscaping or bioretention shall create a soil management plan to prevent compaction, erosion and disturbance of existing soils to the degree possible, establish suitable soils for intended plantings, and shall include salvage and remediation of local on-site soils where feasible.								
UE7	Incorporate climate change adaptation into overall project designs including plant and material choices. Consult the Chicago Wilderness Action Plan for Nature to determine whether your project is within a recommended Resource Protection Area or provides synergies with other portions of the plan.								

REQUIREMENTS URBAN ECOLOGY

CODE	EFFECTIVE JULY 2013 EFFECTIVE JANUARY 2015	EFFECTIVE JANUARY 2018				
UE8	Develop a methodology for conducting a pre-development biological study an project site and surrounding ecosystem or watershed and implement a restorecosystem functionality.					
UE9	Develop methodology for completing a site-specific wildlife assessment projects, including analysis of recommendations for Wildlife Protection and Preservation within the Chicago Wilderness Plan and the City of Chicago's Nature & Wildlife Plan for non-NEPA projects. Report the resulting impacts that the roadway has on surrounding major ecosystems, identifying all non-human life that is impacted by the roadway facility, and provide mitigation and enhancement strategies.	The wildlife assessment should be used to inform the design of nesting locations where feasible and provide protection for endangered species where required by Endangered Species Act. Construction scheduling policies to avoid wildlife disruption should be developed as part of the wildlife assessment.				
UE10 Ensure that roadway performance does not negatively impact wetland areas and mitigate or restore wetlands we feasible. (i.e. Calumet Plan wetland requirements) UE11 Provide roadway plant list updated to with stormwater tolerant plants						
UE11	Provide roadway plant list updated to with stormwater tolerant plants					

CM COMMISSIONING	
OBJECTIVES	REQUIREMENTS
	CM1 <u>CM2</u> CM3 <u>CM4</u> CM5 CM6 CM7 <u>CM8</u> CM9 CM10 CM11
Ensure environmental benefits	
Predict performance	
Document performance and design tools	
STRATEGY	Commissioning and Monitoring Plan
	Maintenance Plan
	Cost Collection Plan

Evaluating the performance of applied strategies is critical to informing maintenance practices and guiding future implementation of sustainable design techniques. To improve the current design and ensure the successful expansion of these practices, commissioning of the project must take place to test design assumptions, determine the long-term performance of the project, and establish maintenance protocols.

Commissioning—via modeling, monitoring, particular testing—confirms that elements have been properly installed, have performed well, and have provided data to inform and refine subsequent design decisions. Progressive improvement is central to the concept of sustainability. The following objectives are carried out most often as reports and documentation, but there are monitoring elements that can be physically embedded in the project.



REQUIREMENTS COMMISSIONING: MODELING

CODE	EFFECTIVE JULY 2013 EFFECTIVE JANUARY 2015 EFFECTIVE JANUARY 2018
CM1	For projects over \$15M, model stormwater Best Management Practices (BMPs) in conjunction with Department of Water Management (DWM) sewer model to analyze effectiveness of design and modify design to improve effectiveness. For projects over \$10M, model stormwater Best Management Practices (BMPs) in conjunction with DWM sewer model to analyze effectiveness of design and modify design to improve effectiveness.
CM2	For projects of \$5 million or more, create a monitoring and commissioning plan. Perform project commissioning 1 year after project completion to ensure goals have been met. All projects to coordinate with maintenance plan.
СМЗ	Collect performance metric data and report on an annual basis.
CM4	Develop a maintenance plan and identify responsible parties as a part of the design process.
CM5	Have a LEED accredited professional on the RE and contractor team .
CM6	Incorporate successful pilot materials into standard specifications.
CM7	Develop Pavement Management Plan. Begin implementation of Pavement Management Plan. Management Plan.
CM8	Include monitoring and commissioning curriculum in training for contractors and consultants.
СМ9	Track costs in pilot maintenance projects and refine maintenance for stormwater best management protocols.
CM10	Launch documentation. Create a platform or home for project Integrate data platform with sister specific data to be housed. Integrate data platform with sister agencies and departments.
CM11	Develop a sustainability life cycle assessment (LCA) for CDOT projects based on data and software from tollway authority, to be used for decision making about project materials and implementation of the Chicago Climate Action Plan.

Policies



3.0 METHODOLOGY

3.1	Applying Sustainability to Chicago Streets	70
	Chicago Street Typologies	
	Cross Walk from Typologies to Building Form and Function	
3.2	Strategies	72
	Moving from Two to Three Dimensions	
	List of Strategies	

3.1 APPLYING SUSTAINABILITY TO CHICAGO STREETS

Chicago has a range of street types, with varying right-of-way dimensions, adjacent land uses, types of users and traffic volumes. Street characterization can be further refined based on location of the street within the city, density of surrounding neighborhoods, special neighborhoods, as well as adjacent conditions such as a landmark parks or natural areas and the underlying soil and hydrology. Design solutions for streets that incorporate environmental data have been piloted throughout the city. These pilot studies inform the methodology discussed in this section. However, certain best practices may not be appropriate for all street typologies. The specifics of the type of street (as well as the environmental and community conditions that characterize that street) should collectively inform the sustainable design solutions proposed to create a great street.

This section discusses the typologies identified and explored through CDOT's recent Complete Streets initiative and how those typologies and a specific modal hierarchy should inform design decisions for Chicago's transportation infrastructure and public right-of-way. This section also discusses how environmental data informs the three-dimensional component of infrastructure design to get to great streets and presents strategies that can achieve the objectives and requirements of sustainable design.



CHICAGO STREET TYPOLOGIES

Nuances characterize streets and their use and performance. A roadway's form and function usually starts the design discussion, and as the following typologies illustrate, land use and surrounding building form and function provide another level of characterization. All of these elements influence which best practices should be applied.

It is important to keep in mind that typologies do not define specific places but help to cluster similar characteristics into general groups. As the Complete Streets document notes, these typologies provide an impression of the current state of the regional street network in scoping future work in conjunction with a range of data points. Designers should rely on field visits and fine-grained data to best approach the design of infrastructure in a specific locality.

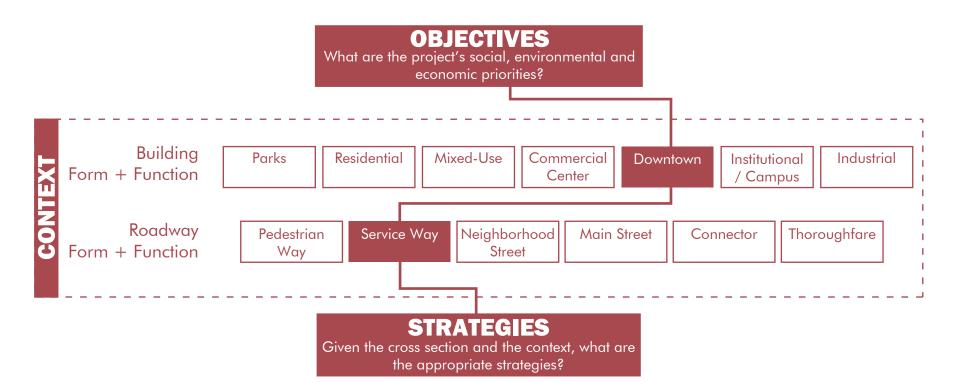
The typologies below were identified for Chicago streets:

Thoroughfare
Connector
Main Street
Neighborhood Streets
Service Ways
Pedestrian Ways

CROSS WALK FROM TYPOLOGIES TO BUILDING FORM AND FUNCTION

As noted in the Complete Streets document, functional classification is required by the Federal Highway Administration for projects that use federal funds. This classification system is largely auto-centric, which limits its usefulness in an urban context. The typologies presented in the Complete Streets document are an alternative organization that steers designers to consider the wider context of the infrastructure, while still linking them to federal categories to clarify the linkage when the city applies for and receives federal money.

To best implement ecological services in the public way, it is vital that project managers and designers consider the adjacent land use and building form and function: cross walk between the Chicago-specific typology and the Chicago-specific land use. Land use varies significantly as streets roll out across the city. The changing context reinforces that there is no simple assumption for land use: projects have to respond to individual intersections and blocks.

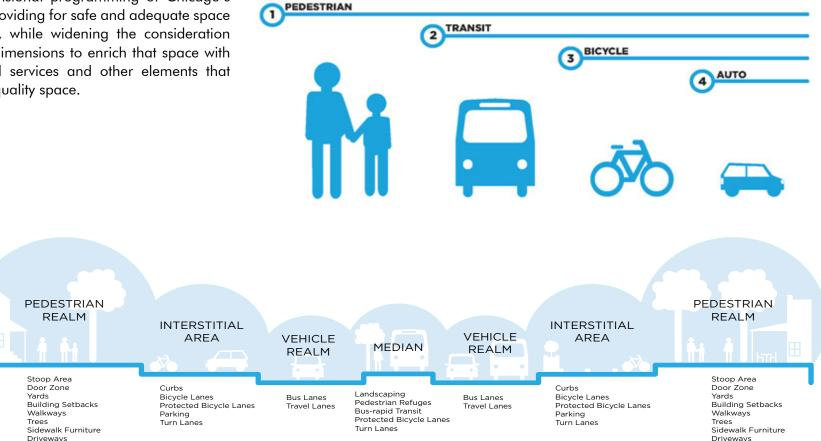


3.2 STRATEGIES

MOVING FROM TWO TO THREE DIMENSIONS

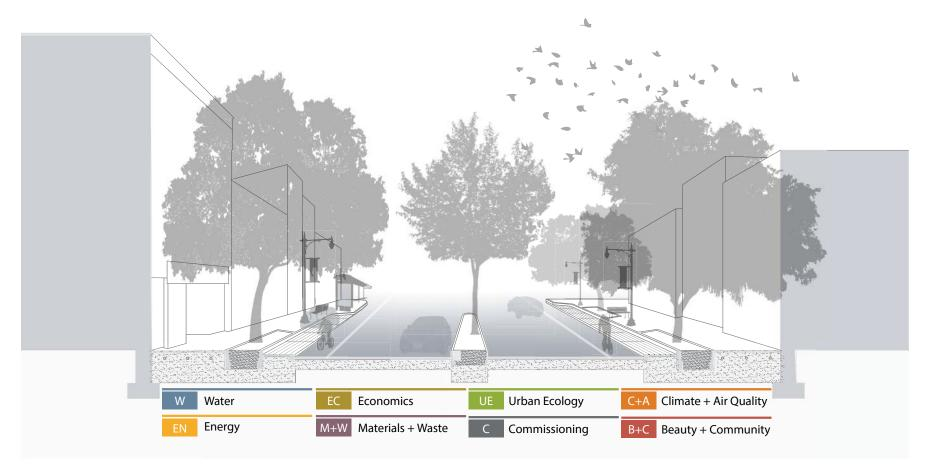
Within Complete Streets Chicago, information is provided for the horizontal arrangement of travel modes within the street. These recommendations set the modal hierarchy and provide suggestions on widths, arrangement, and additional safety features, creating a safe and efficient travel experience while lessening conflicts among modes. As noted, a modal hierarchy that prioritizes the safe movement of pedestrian and transit users—combined with a consideration of the community context—inverts the classic infrastructure design process. However, to achieve a great street, the design of that space must include information to shape a quality place and provide an ecological service.

guidelines incorporate both the These two-dimensional programming of Chicago's streets, providing for safe and adequate space for travel, while widening the consideration to three dimensions to enrich that space with ecological services and other elements that create a quality space.



Sustainable Urban Infrastructure Perspective

Data helps a designer to effectively enrich the complete cross section (above and below grade). Designers should reach for plans and GIS layers—which explain where urban heat island hot spots are located, what specific soil conditions are, what the surrounding land uses are—so that these points inform the calculations made to ensure that the design will perform as needed, achieving critical objectives.



LIST OF STRATEGIES

The following sample of strategies help a designer implement new requirements.

The strategies listed in this section are a sample of the full list of strategies outlined in Volume II. They demonstrate for the designer, the interested community member, the local official, and the project implementers the various ways to achieve the objectives listed under each category. Some strategies, as shown in their arrangement and consolidation in Volume 2, work together seamlessly to achieve multiple objectives: achieving more with one action.

W Water	MW Materials + Waste	UE Urban Ecology
1.1 Stormwater Pavement	4.1 Waste Management and Reduction	7.1 Soil Strategy
1.2 Stormwater Landscape	4.2 Recycled Materials	7.2 Tree Canopy
1.3 Irrigation	4.3 Cool Pavement	7.3 Site Vegetation
1.4 Stormwater Pollution Plan	4.4 Transport Distance	
	4.5 Warm Mix Asphalt	
EN Energy	CA Climate + Air Quality	C Commissioning
2.1 Urban Responsive Lighting	5.1 Construction Air Quality	8.1 Commissioning and Monitoring Plan
2.2 Alternative Energy Use	5.2 Alternative Fueling Sources	8.2 Maintenance Plan
		8.3 Cost Collection Plan
EC Economics	BC Beauty + Community	-
3.1 Sustainability Valuation	6.1 Noise Mitigation Plan	
	6.2 Education Outreach	

6.3 Stakeholder Involvement Plan

PERFORMANCE MEASURES

The strategies enable project managers to meet the CDOT requirements. The more projects managers delve into addressing environmental services in their infrastructure projects, the more clear it is that as a strategy acheives a requirement, it also acheives multiple objectives. In addition to local attention and need for information on how well projects perform, the Federal government, and other grant agencies have also begun requiring performance metrics. Given the strong interest in knowing project performance in quantitative terms, a series of performance metrics have been identified for each strategy. These are provided in detail in Volume 2, along with each strategy. Below is a selection of performance measures for the strategies.

W Water

Permeable Pavement Installed

Infiltration Planters Installed

Potable Water Reduced

MW Materials + Waste

Waste Diverted from Landfill

Post-industrial Materials Used

High Albedo Pavement Installed

Local and Regional Materials Used

Warm Mix Asphalt Installed

EN Energy

Reduction in Electricity Use

Renewable Energy in Public Way

EC Economics

Design Refinements Made Based on Sustainability Valuation

Value Created for Chicago

CA Climate + Air Quality

Contractor Fleet Using Alternative Energy

Alternative Fueling Stations Installed

BC Beauty + Community

Projects with Noise Mitigation Plan

Partnerships Made to Maximize Sustainability
Outside the Public Way

Projects with Stakeholder Involvement Plan

UE Urban Ecology

Adequate Soil Medium Per Tree

Landscape Installed

Trees Removed, Replaced, Maintained

C Commissioning

Projects with Commissioning and Monitoring Plan

Projects with a Maintenance Plan

Design Adjustments Made Based on Stormwater Modeling



4.0 IMPLEMENTATION

4.1	Processes	78	
	Complete Streets		
4.2	Matrices	80	
	W Water EN Energy EC Economics MW Materials + Waste CA Climate + Air Quali BC Beauty + Communit UE Urban Ecology CM Commissioning		
4.3	Worksheets	90	
	Design Checklist		
	Implementation Checklist		
4.4	Illustrative Scenarios	92	
	Neighborhood/Residential S	Street	
	Main/Commercial Street		
	Throughfare/Mixed Use Stre	eet	
	Other Street Design Elemen	ıts	
4.5	Use of this Manual	110	
	CDOT Private Development Utilities Sister Agencies Governmental Agencies		

Sister Departments

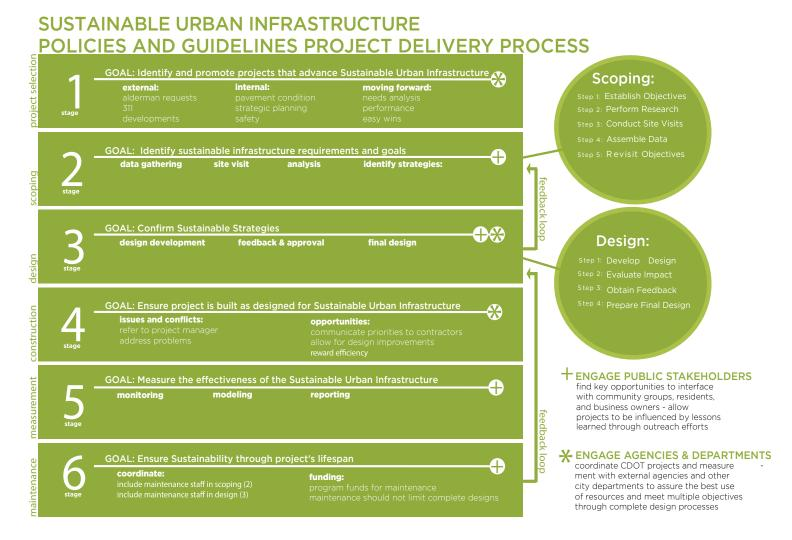
Community

4.1 PROCESSES

COMPLETE STREETS

The sustainable design goal setting and requirements identified in this document will be seamlessly woven into the project delivery process identified in the Complete Streets project delivery process.

Sustainable Infrastructure Process Diagram









80

4.2 MATRICES

Project managers want to understand at a glance what requirements apply to their project to quickly assess whether their scope and budget can accommodate these actions. The matrices in this section show how the requirements, organized by category, apply (or do not!) to each CDOT program area. The table below identifies the trial requirements by project type for sister departments, agencies, utilities, and private developers who work in the public way. Prior to formally adopting these requirements, CDOT will perform pilot studies with these organizations, incorporating their feedback and lessons learned before finalizing a mandatory set of requirements

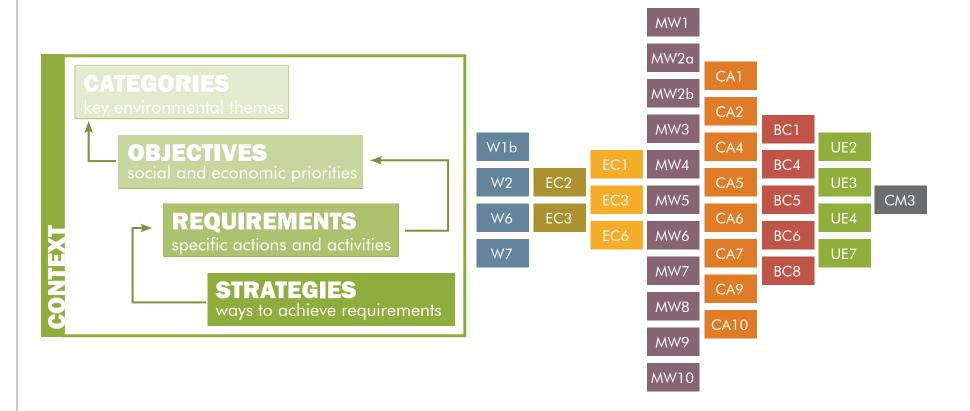


TABLE 1: WATER REQUIREMENT MATRIX

CDOT Project Type	Wla	W1b	W2	W3	W4	W5	9M	/M	8M	6M	W10			
Signal														
Red Light Running Cameras														
Signage & Pavement Marking Improvements														
Lighting Projects														
Tree Planting and Landscape		Χ	Χ				Χ	Χ	Χ	Χ	Х			
ADA Ramp Improvements							Χ	Χ						
Pedestrian Safety Infrastructure Improvements							Χ	Χ	Χ					
Resurfacing		Х	Х				Χ	Χ	Χ					
Bike Facility Projects							Χ	Χ	Χ					
Bridge Repair including Painting (not replacement)							Χ	Χ						
Sidewalk and Miscellaneous Concrete Projects		Х	Х				Х	Χ						
Vertical Clearance Improvements		Х	Х	Х	Х	Х	Χ	Χ	Χ					
Landscaped Median Improvements		Х	Х			Х	Χ	Χ	Χ		Х			
Traffic Calming		Х	Х			Х	Χ	Χ	Χ					
Transit Projects (BRT and Stations)		Χ	Х	Χ	Χ	Х	Χ	Χ	Χ	Χ	Х			
City Funded Capital Projects		Χ	Χ			Х	Χ	Χ	Χ	Χ	Х			
CREATE/Rail Projects		Х	Х	Х	Х	Х	Χ	Χ	Χ	Χ	Х			
Alley Improvements	Х		Х	Χ	Χ	Х	Χ	Χ						
Streetscape Projects	Х		Χ	Χ	Χ	Х	Χ	Χ	Χ	Χ	Х			
Federal Aid Capital Projects (Highways)	Х		Χ	Х	Χ	Х	Χ	Χ	Χ	Χ	Х			
WPA/Industrial Streets	Х		Х	Х	Х	Х	Χ	Χ	Χ	Χ	Х			
Bike Stations		Χ	Χ	Χ	Χ	Х	Χ	Χ	Χ	Χ	Х			
Major Roadway Realignment	Х		Х	Х	Х	Х	Χ	Χ	Χ	Χ	Х			
Major Roadway Reconstruction	Х		Х	Х	Х	Х	Χ	Χ	Χ	Χ	Х			
Bridges (Replacement and New)	Х		Х	Х	Χ	Х	Χ	Χ	Χ	Χ	Х			
Riverwalk	Х		Х	Х	Х	Х	Χ	Χ	Χ	Χ	Х			
Pedestrian Safety Zone		Х	Х				Х	Χ						

TABLE 2: ENERGY REQUIREMENT MATRIX

CDOT Project Type	Ä	EN2	EN3	EN4	EN5	EN6	EN7				
Signal			Х			Х					
Red Light Running Cameras			Х			Х					
Signage & Pavement Marking Improvements											
Lighting Projects	Х	Х		Χ	Х	Χ					
Tree Planting and Landscape											
ADA Ramp Improvements											
Pedestrian Safety Infrastructure Improvements			Х			Х					
Resurfacing						Х					
Bike Facility Projects			Х			Х					
Bridge Repair including Painting (not replacement)						Х					
Sidewalk and Miscellaneous Concrete Projects											
Vertical Clearance Improvements	Х	Х	Х	Х	Х	Х					
Landscaped Median Improvements						Х					
Traffic Calming											
Transit Projects (BRT and Stations)	Х	Х	Х	Х	Х	Х	Х				
City Funded Capital Projects	Х	Х	Х	Х	Х	Х					
CREATE/Rail Projects	Х	Х	Х	Х	Х						
Alley Improvements	Х	Х		Х	Х						
Streetscape Projects	Х	Х	Х	Х	Х	Х					
Federal Aid Capital Projects (Highways)	Х	Х	Х	Х	Х	Х					
WPA/Industrial Streets	Х	Х	Х	Х	Х	Х					
Bike Stations	Х			Х		Х					
Major Roadway Realignment	Х	Х	Х	Х	Х	Х					
Major Roadway Reconstruction	Х	Х	Х	Х	Х	Χ					
Bridges (Replacement and New)	Х	Х	Х	Х	Х	Х					
Riverwalk	Х	Х		Х	Х	Х					
Pedestrian Safety Zone			Χ			Χ					

TABLE 3: ECONOMICS REQUIREMENT MATRIX

CDOT Project Type	EC1	EC2	EC3						
Signal		Х	Χ						
Red Light Running Cameras			Х						
Signage & Pavement Marking Improvements			Χ						
Lighting Projects		Χ	Х						
Tree Planting and Landscape			Х						
ADA Ramp Improvements			Х						
Pedestrian Safety Infrastructure Improvements		Х	Х						
Resurfacing		Х	Х						
Bike Facility Projects		Х	Х						
Bridge Repair including Painting (not replacement)		Х	Х						
Sidewalk and Miscellaneous Concrete Projects			Х						
Vertical Clearance Improvements	Х	Х	Х						
Landscaped Median Improvements		Х	Х						
Traffic Calming		Х	Х						
Transit Projects (BRT and Stations)	Х	Х	Х						
City Funded Capital Projects	Х	Х	Х						
CREATE/Rail Projects	Х	Х	Х						
Alley Improvements		Х	Х						
Streetscape Projects		Х	Х						
Federal Aid Capital Projects (Highways)	Х	Х	Х						
WPA/Industrial Streets		Х	Х						
Bike Stations		Х	Х						
Major Roadway Realignment	Х	Х	Х						
Major Roadway Reconstruction	Х	Х	Χ						
Bridges (Replacement and New)	Х	Х	Х						
Riverwalk	Х	Х	Х						
Pedestrian Safety Zone		Χ	Χ						

TABLE 4: MATERIALS & WASTE REQUIREMENT MATRIX

CDOT Project Type	MW	MW2a	MW2b	WW3	WW4	9MW	WW7	WW8	MW10	MW11		
Signal	Х	Χ	Χ	Χ	Х		Χ	Χ	Χ			
Red Light Running Cameras					Х		Χ		Χ			
Signage & Pavement Marking Improvements	Х											
Lighting Projects	Х	Х	Х	Χ	Х		Χ	Χ	Χ			
Tree Planting and Landscape	Х					Χ				Х		
ADA Ramp Improvements	Х	Х	Х	Х	Х					Х		
Pedestrian Safety Infrastructure Improvements	Х	Х	Х	Х	Х		Χ	Χ		Х		
Resurfacing	Х	Х	Х	Х	Х	Χ	Х	Х		Х		
Bike Facility Projects	Х	Х	Х	Х	Х		Х	Х		Х		
Bridge Repair including Painting (not replacement)	Х		Х	Х	Х		Х	Х	Х	Х		
Sidewalk and Miscellaneous Concrete Projects	Х	Х	Х		Х		Χ			Х		
Vertical Clearance Improvements	Х	Х	Х	Х	Х	Χ	Χ	Χ	Χ	Х		
Landscaped Median Improvements	Х			Х	Х	Χ	Х	Х		Х		
Traffic Calming	Х	Х	Х	Х	Х	Χ	Х	Χ		Х		
Transit Projects (BRT and Stations)	Х	Х	Х	Х	Х			Χ	Х	Х		
City Funded Capital Projects	Х	Х	Х	Χ	Х	Χ	Х	Χ	Χ	Х		
CREATE/Rail Projects												
Alley Improvements	Х	Х	Х	Х	Х		Χ	Х		Х		
Streetscape Projects	Х	Х	Х	Х	Х	Χ	Х	Х	Х	Х		
Federal Aid Capital Projects (Highways)	Х	Х	Х	Х	Х	Χ	Χ	Х	Χ	Х		
WPA/Industrial Streets	Х	Х	Х	Χ	Х	Χ	Χ	Χ	Χ	Х		
Bike Stations	Х	Х	Х							Х		
Major Roadway Realignment	Х	Х	Х	Х	Х	Χ	Х	Х	Х	Х		
Major Roadway Reconstruction	Х	Х	Х	Х	Х	Χ	Χ	Х	Х	Х		
Bridges (Replacement and New)	Х	Х	Х	Х	Х	Χ	Χ	Х	Х	Х		
Riverwalk	Х	Х	Х	Х	Х	Х	Χ	Х	Х	Х		
Pedestrian Safety Zone		Χ	Χ	Χ	Χ		Χ	Χ		Χ		

TABLE 5: CLIMATE AND AIR QUALITY REQUIREMENT MATRIX

CDOT Project Type	CA1	CA2	CA3	CA4	CA5	CA6	CA7	CA8	CA9	CA10			
Signal	Х	Χ		Χ		Χ	Χ	Χ	Χ	Χ			
Red Light Running Cameras	Х	Х		Х		Χ	Х			Х			
Signage & Pavement Marking Improvements	Х	Х		Х		Х	Х		Х	Х			
Lighting Projects	X	Х		Х		Х	Х		Х	Х			
Tree Planting and Landscape	Х	Х		Х		Х	Х		Х	Х			
ADA Ramp Improvements	Х	Х		Х		Х	Х		Х	Х			
Pedestrian Safety Infrastructure Improvements	Х	Х		Х		Χ	Х		Х	Х			
Resurfacing	Х	Х		Х		Χ	Х		Х	Х			
Bike Facility Projects	Х	Х		Х		Χ	Х	Х	Х	Х			
Bridge Repair including Painting (not replacement)	Х	Х		Х		Χ	Х		Х	Х			
Sidewalk and Miscellaneous Concrete Projects	Х	Х		Х		Х	Х		Х	Х			
Vertical Clearance Improvements	Х	Х		Х		Х	Х		Χ	Х			
Landscaped Median Improvements	Х	Х		Х		Χ	Х		Х	Х			
Traffic Calming	Х	Х		Х		Х	Х		Χ	Х			
Transit Projects (BRT and Stations)	Х	Х	Х	Х	Х	Х	Х	Х	Χ	Χ			
City Funded Capital Projects	Х	Х	Х	Х		Х	Х	Х	Χ	Х			
CREATE/Rail Projects				Х		Х	Х	Х	Х	Х			
Alley Improvements	Х	Х		Х		Χ	Х		Х	Х			
Streetscape Projects	Х	Х	Х	Х		Х	Х	Х	Χ	Х			
Federal Aid Capital Projects (Highways)	Х	Х	Х	Х	Х	Х	Х	Х	Х	Х			
WPA/Industrial Streets	Х	Х	Х	Х		Х	Х		Χ	Χ			
Bike Stations	Х	Х	Х	Х	Х	Х	Х						
Major Roadway Realignment	Х	Х	Х	Х	Х	Х	Х	Х	Х	Х			
Major Roadway Reconstruction	Х	Х	Х	Х	Х	Х	Х	Х	Х	Х			
Bridges (Replacement and New)	Х	Х		Х	Х	Х	Х		Х	Х			
Riverwalk	Х	Х		Х	Х	Х	Х		Х	Х			
Pedestrian Safety Zone	X	Х		Х		Х	Х		Х	Х			

CONCLUSION

TABLE 7: BEAUTY AND COMMUNITY REQUIREMENT MATRIX

CDOT Project Type	BC1	BC2	BC3	BC4	BC5	BC6	BC7	BC8				
Signal												
Red Light Running Cameras												
Signage & Pavement Marking Improvements												
Lighting Projects				Х	Χ							
Tree Planting and Landscape	X											
ADA Ramp Improvements												
Pedestrian Safety Infrastructure Improvements				Х	Х							
Resurfacing					Х							
Bike Facility Projects			Х	Х								
Bridge Repair including Painting (not replacement)					Х							
Sidewalk and Miscellaneous Concrete Projects				Х	Х							
Vertical Clearance Improvements			Х	Х	Х	Х	Х	Х				
Landscaped Median Improvements	Х		Х	Х	Х		Χ	Х				
Traffic Calming	Х			Х	Х							
Transit Projects (BRT and Stations)	Х		Х	Х	Х	Х	Χ	Х				
City Funded Capital Projects	Х		Х	Х	Х	Χ	Χ	Х				
CREATE/Rail Projects				Х	Х	Χ						
Alley Improvements	X			Х	Х							
Streetscape Projects	Х	Х	Х	Х	Х	Х	Χ	Х				
Federal Aid Capital Projects (Highways)	Х	Х	Х	Х	Х	Х	Χ	Х				
WPA/Industrial Streets	Х		Х	Х	Х	Х		Х				
Bike Stations	Х			Х	Х	Х	Χ	Х				
Major Roadway Realignment	Х	Х	Χ	Х	Х	Х	Χ	Х				
Major Roadway Reconstruction	Х	Х	Х	Х	Х	Х	Х	Х				
Bridges (Replacement and New)	Х		Χ	Х	Х	Х	Χ	Х				
Riverwalk	Х		Х	Х	Х	Χ	Χ	Х				
Pedestrian Safety Zone				Х	Х	Х		Х				

TABLE 6: URBAN ECOLOGY REQUIREMENT MATRIX

CDOT Project Type	UE1	UE2	UE3	UE4	UE5	UE6	UE7				
Signal											
Red Light Running Cameras											
Signage & Pavement Marking Improvements											
Lighting Projects											
Tree Planting and Landscape	Χ	Χ	Χ	Χ			Χ				
ADA Ramp Improvements											
Pedestrian Safety Infrastructure Improvements		Х	Х	Χ			Χ				
Resurfacing	Х	Х	Х	Χ		Χ	Χ				
Bike Facility Projects	Х	Х	Х	Χ			Χ				
Bridge Repair including Painting (not replacement)					Х						
Sidewalk and Miscellaneous Concrete Projects		Х	Х	Χ			Χ				
Vertical Clearance Improvements	Х	Х	Х	Х		Х	Х				
Landscaped Median Improvements			Х	Х		Χ	Χ				
Traffic Calming		Х	Х	Χ			Χ				
Transit Projects (BRT and Stations)	Χ	Х	Χ	Χ		Χ	Χ				
City Funded Capital Projects	Χ	Х	Х	Χ	Х	Χ	Χ				
CREATE/Rail Projects	Х	Х	Х	Χ	Х	Χ	Χ				
Alley Improvements											
Streetscape Projects	Х	Х	Х	Х	Х	Х	Χ				
Federal Aid Capital Projects (Highways)	Х	Х	Х	Х	Х	Х	Χ				
WPA/Industrial Streets	Х	Х	Х	Х	Х	Х	Χ				
Bike Stations	Х	Х	Х	Х			Χ				
Major Roadway Realignment	Х	Х	Х	Х	Х	Х	Χ				
Major Roadway Reconstruction	Х	Х	Х	Х	Х	Х	Х				
Bridges (Replacement and New)	Х	Х	Х	Х	Х	Х	Х				
Riverwalk	Х	Х	Х	Х	Х	Х	Χ				
Pedestrian Safety Zone		Х	Х	Х			Χ				

TABLE 8: COMMISSIONING REQUIREMENT MATRIX

CDOT Project Type	CM1	CM2	CM3	CM4	CM5						
Signal			Х								
Red Light Running Cameras			Х								
Signage & Pavement Marking Improvements			Χ								
Lighting Projects		Х	Χ	Χ							
Tree Planting and Landscape		Χ	Х	Χ							
ADA Ramp Improvements			Х								
Pedestrian Safety Infrastructure Improvements			Х								
Resurfacing			Х								
Bike Facility Projects		Х	Х	Χ							
Bridge Repair including Painting (not replacement)			Х								
Sidewalk and Miscellaneous Concrete Projects			Х								
Vertical Clearance Improvements	Х		Х								
Landscaped Median Improvements		Х	Х	Χ							
Traffic Calming			Х								
Transit Projects (BRT and Stations)		Х	Х	Χ	Х						
City Funded Capital Projects	X	Х	Х	Χ	Χ						
CREATE/Rail Projects			Х								
Alley Improvements		Х	Х	Х							
Streetscape Projects	Х	Х	Х	Х	Χ						
Federal Aid Capital Projects (Highways)	Х	Х	Х	Х	Х						
WPA/Industrial Streets	Х	Х	Х	Х							
Bike Stations		Х	Х	Х	Х						
Major Roadway Realignment	Х	Χ	Х	Χ	Χ						
Major Roadway Reconstruction	Х	Χ	Х	Χ	Х						
Bridges (Replacement and New)			Х								
Riverwalk		Χ	Х	Х	Х						
Pedestrian Safety Zone			Х								

4.3 WORKSHEETS

DESIGN CHECKLIST

This document is an organizing tool for designers to document their consideration and selection of the requirements appropriate for their project. It allows the diversity of requirements to be summarized neatly on one page and provide, at a glance, the sustainability elements the project will focus on.

Project Number	Project Name					
CONCEPTUAL DESIGN	(< 10 percent design)					
Identify the CDOT functions list to the right.	tion that best applies to your project from the	□ Signal □ Red Light Running Cameras □ Signage & Pavement Marking □ Lighting Projects □ Tree Planting □ ADA Ramp	□ Pedestrian Sa □ Arterial Resurl □ Bike Facility (p □ Bridge Repair □ Sidewalk/Misc □ Vertical Cleara □ Landscaped M	facing primarily striping) (not replace) c Concrete ance	☐ Traffic Calming ☐ Transit Projects (BRT) ☐ Alley Improvements ☐ City-funded Capital Projects ☐ CREATE/rail projects ☐ Streetscape ☐ Federal Aid Capital Projects	□ WPA/Industrial Streets □ Bike Stations □ Major Roadway Alignment □ Major Roadway Recontruction □ Bridge Replacement □ Riverwalk □ Pedestrian Safety Zone
2. From Table 2, which W type?	/ATER requirements apply to your project	□ W2	□ W4 □ W5 □ W6	□ W7 □ W8 □ W9	□ W10	
type?	NERGY requirements apply to your project	□ EN2 □ EN3	□ EN4 □ EN5 □ EN6	□ EN7		
project type?	CONOMICS requirements apply to your	□ EC1 □ EC2 □ EC3				
5. From Table 5, which M your project type?	ATERIALS & WASTE requirements apply to	□ MW2a or □ W2b	☐ MW4☐ MW5☐ MW6	□ MW7 □ MW8 □ MW9	□ MW10 □ MW11	
6. From Table 6, which C to your project type?	LIMATE & AIR QUALITY requirements apply	□ CA2	□ CA4 □ CA5 □ CA6	□ CA7 □ CA8	□ CA9 □ CA10	
7. From Table 7, which U your project type?	RBAN ECOLOGY requirements apply to	□ UE2	□ UE4 □ UE5 □ UE6	□ UE7		
8. From Table 8, which B apply to your project type	EAUTY AND COMMUNITY requirements ?	□ BC2	□ BC4□ BC5□ BC6	□ BC7 □ BC8 □ BC9		
project type?	OMMISSIONING requirements apply to your	□ CM2	□ CM3 □ CM4	□ CM5		
	equirements matrix for full description of each a					
11. Identify the types of d	ata needed for your project from the data matri	X.				

IMPLEMENTATION CHECKLIST

This document lives with the project documentation, providing a record as the project advances of which sustainability requirements were attempted, and how those were finally achieved.

Project Number Project Name				Project Manager
REVIEW ITEMS				
A. INITIATION & SCOPING	Yes	No ⁽¹⁾	N/A	REMARKS
Does this project promote sustainability				
Did the project team evaluate potential synergies with nearby CDOT and Water Dept. projects?				
3. Did the project team coordinate with utility agencies to avoid construction inefficiencies?				
4. Did the project team consider partnering with nearby community groups and adjacent property owners to maximize co-benefits?				
B. CONCEPTUAL DESIGN (to be completed after 10% design)	Yes	No ⁽¹⁾	N/A	REMARKS
1. Has the project team identified the applicable requirements and appropriate data needs for the project?				
Has the project team identified preliminary strategies to meet the requirements?		QÆ		
3. Does the conceptual design for the project meet all the requirements from the SUI Manual?	Ц×			
Additional info:				
C. DESIGN DEVELOPMENT	Yes	No ⁽¹⁾	N/A	REMARKS
Has the project team collected all applicable data to design sustainable strategies (i.e. percolation tests)?	П			
2. Has the project team incorporated sustainable strategies from Volume II of the Manual to meet the applicable requirements?	口		D	
Does the preliminary design for the project meet all the requirements from the Sustainable Urban Infrastructure Manual?				
4. Are there liquidated damages in the contract associated with the sustainable requirements?				
Do the contract documents require the contractor to track the installation of sustainable components?	Ď			
Additional info:				
D. Construction, Maintenance & Performance				
Have the sustainable elements been installed per plans?				
2. Has the project team coordinated with local community groups to maintain streetscape?				
3. Have special commissioning or maintenance needs been identified? If so, what are they?				
4. Did the project follow the Erosion and Sediment Control Plan?				
Additional info:	•			

4.4 ILLUSTRATIVE SCENARIOS

This document proposes a change in our understanding of what infrastructure can achieve, and is illustrated in the cross-sections in this section.

The designer needs to keep the specifics of the site in mind as they explore which best practices to attempt. For example, having a project in a sewer or flood-sensitive area increases the need for flood control and stormwater management techniques. Proximity to a landmark park or natural area will influence the design of stormwater techniques, plant selection, and location, as well as lighting type and location. In every case, which techniques are used should relate specifically to the underlying environmental conditions as well as surrounding land use and planned development. As these cross sections illustrate, typology influences how and which best practices are implemented.

PHILOSOPHY OF THE SPECTRUM OF APPLICATION:

KEY PRINCIPLES

Don't put it back the same way. This a new day for Chicago—a day in which we will not keep putting back 19th- or even 20th-century technologies in our streets, but instead will be implementing features that will enhance the performance of the streets, turning them from a liability to highly performing infrastructure in the city. Chicago's streets will not only move people through the city but will improve the environment and provide better-quality places for residents and businesses.

One size does not fit all. Street types and adjacent uses vary widely across the city. The appropriate design will be developed once an understanding of the users and specific site conditions and needs are understood. A series of questions and list of resources are provided within the checklist/process.

Green infrastructure is not an option; it is an integral part of CDOT's work and will be folded into every project. Implementation of green infrastructure will most often be of a surgical manner on the wide range of individual projects CDOT carries out every day. In addition to satisfying the need of that specific work order, designers will find ways to implement green infrastructure. While reconstruction of the full-street right-of-way offers the optimal situation for implementation, it is not always possible. However, something can be done on every project.

ILLUSTRATIVE SCENARIOS

The vision for Chicago's street infrastructure builds on the key principles above. The key to long-term implementation lies in keeping a strong vision while finding opportunities to implement projects at a range of scales across the city that will cumulatively create a strong green infrastructure throughout Chicago's streets.

A key part of the design approach advocated in these guidelines is to identify within each typology those elements to be redesigned or enhanced for environmental performance. It is these elements that receive technical attention within the design manual (Volume 2). For example, a bumpout can be implemented and designed to accept and filter stormwater from the street. A utility cut to replace a water main can be backfilled with gravel and paved with permeable pavers to infiltrate water from the roadway. These methods of redesigning the street through the discreet elements in the right-of-way will cumulatively begin to address the environmental challenges we face relative to stormwater, energy usage, urban heat island, and so on.







Full reconstruction of the right-of-way from building to building provides the best opportunity for implementing the full spectrum of sustainability practices: Those that will achieve all environmental goals while supporting neighborhood quality and economic development. This vision comprises all possible elements a street is capable of including to be a great street—from accommodating safer travel to developing tree canopy and infiltrating water to closing the loop on materials and energy usage. Achieving these goals lies in identifying opportunities within each CDOT project to have an environmental effect (e.g., replacing impervious pavement with pervious; developing better soils for our street trees; providing bumpouts and refuge islands for pedestrian safety that also serve to infiltrate water). Each project can put something back that performs better in the short and long term.

EXAMPLE 1: NEIGHBORHOOD/RESIDENTIAL STREET, 66-FOOT RIGHT-OF-WAY

Chicago is a residential and very livable city, with neighborhoods that are characterized by a local character and a vibrant culture. Residential streets comprise a great percentage of the streets in Chicago. The opportunities to implement green infrastructure design in residential streets is high since overall traffic volumes are lower and there is often more space within the right-of-way to design ecological features such as stormwater and planting features.

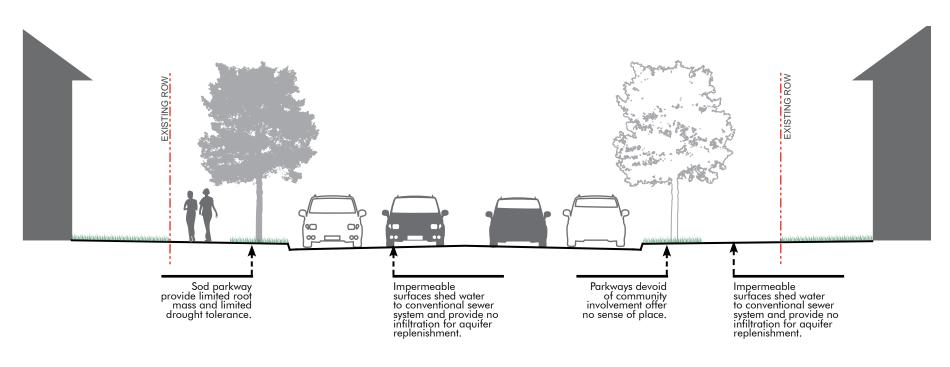
The example of a 66-foot right-of-way is in a residential context. The section shows a full reconstruction wherein all sections (travelway, interstitial/eco-zone, and sidewalk zone) are redesigned for ecological purposes that improve the character and quality of the street

Requirements of the project:

- (W1A, W2, W5, W6, W8)
- 2. Increase planting mass and urban 2. Replacing adjacent pavements in the ecological performance and quality for the neighborhood (BC4,UE1, UE2, UE3, UE4,UE6, UE9)
- 3. Accommodate cyclists safely in the roadway
- 4. Reduce urban heat island effect and improve air quality (MW6, MW7, MW10)
- 5. Maximize the use of local and recycled materials (MW2, MW11)
- 6. Minimize energy use through efficient lighting (EN1, EN2, EN3, EN4, EN7,
- 7. Monitor the performance of the project (CM1, CM2, CM3, CM4)

The design does this by:

- 1. Capture, store, and infiltrate stormwater 1. Enhancing parkway planters as bioswales to increase tree canopy and shrub layer at the ground plane.
 - sidewalk and parking lane and using structural soil in the subgrade to infiltrate water and expand the root-zone area.
 - 3. Providing bumpouts where possible to increase planting density and infiltration area, and thus shortening street-crossing distance for pedestrians.
 - 4. Shedding water from the travelway to these infiltration areas.
 - 5. Situating benches and other neighborhood markers logically to enhance a sense of place.
 - 6. Using recycled aggregates and water in the pavement.
 - 7. Using lamps that meet Illuminating Engineering Society (IES) standards and using fixtures that eliminate glare and bleed.
 - 8. Employing sensors to monitor pavement performance.



NEIGHBORHOOD STREET - BEFORE



NEIGHBORHOOD STREET - BEFORE

EXAMPLE 1: NEIGHBORHOOD/ RESIDENTIAL STREET, 66 FOOT RIGHT-OF-WAY



W

Native parkway bioswale (captures stormwater for storage and infiltration)

ВС

Public art/ interpretive signage opportunities for public education

CA

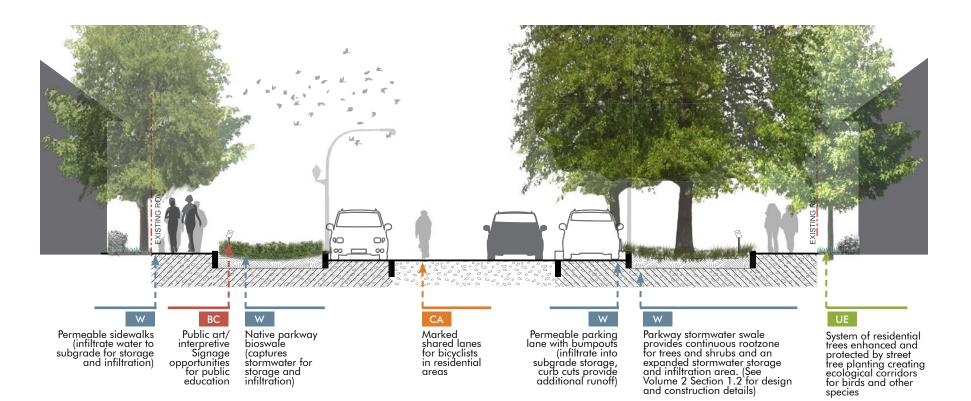
Marked shared lanes for bicyclists in residential areas

W

Permeable parking lane with bumpouts (infiltrate into subgrade storage, curb cuts provide additional runoff)

W

Permeable sidewalks (infiltrate water to subgrade for storage and infiltration)



NEIGHBORHOOD / RESIDENTIAL







species

NEIGHBORHOOD / RESIDENTIAL STREET - PRECEDENTS

EXAMPLE 2: MAIN/COMMERCIAL STREET, 80 FOOT RIGHT-OF-WAY

Requirements apply to commercial streets, and the goals project managers select may not vary dramatically from those selected for neighborhood, corridor, or special district areas. However, space may be tighter because of travel demands and higher volume of users of the right-of-way, including the need to preserve pavements for sidewalk activities such as bus stops, cafes, or vendor space.

In a commercial application, stormwater infiltration and storage may need to be handled primarily through permeable pavements with gravel storage placed below grade. Permeable pavements adjacent to street tree plantings can be designed with structural soil that will allow for an expanded root zone. Developing a mature canopy is critical to reducing the urban heat island effect in a paved roadway. The shading and cooling provided by evapotranspiration will improve the quality of streets for people.

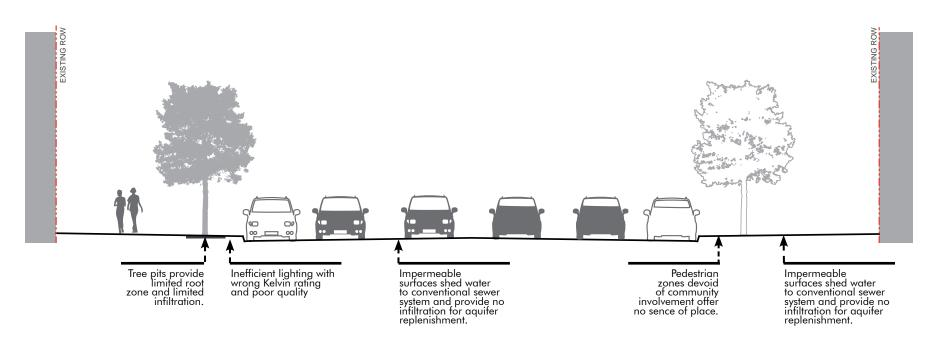
Commercial streets also present placemaking opportunities, reflecting neighborhood history and character and drawing pedestrians and cyclists into local shopping and services.

Requirements of the project:

- 1. Capture, store, and infiltrate stormwater 1. Enhancing parkway planters as bioswales (W1A, W2, W5, W6, W8)
- 2. Increase planting mass and urban 2. Replacing adjacent pavements in the ecological performance and quality for the neighborhood (BC4,UE1, UE2, UE3, UE4,UE6, UE9)
- 3. Accommodate cyclists safely in the roadway
- 4. Reduce urban heat island effect and improve air quality (MW6, MW7, MW10)
- 5. Maximize the use of local and recycled materials (MW2, MW11)
- 6. Minimize energy use through efficient lighting (EN1, EN2, EN3, EN4, EN7, EN8)
- 7. Monitor the performance of the project (CM1, CM2, CM3, CM4)

The design does this by:

- to increase tree canopy and shrub layer at the ground plane.
- sidewalk and parking lane and using structural soil in the subgrade to infiltrate water and expand the rootzone area.
- 3. Providing bumpouts where possible to increase planting density and infiltration area, and thus shortening street-crossing distance for pedestrians.
- 4. Shedding water from the travelway to these infiltration areas.
- 5. Situate benches and other neighborhood markers logically to enhance a sense of place.
- 6. Using recycled aggregates and water in the pavement.
- 7. Using lamps that meets IES standards and using fixtures that eliminate glare and bleed.
- 8. Employing sensors to monitor pavement performance.

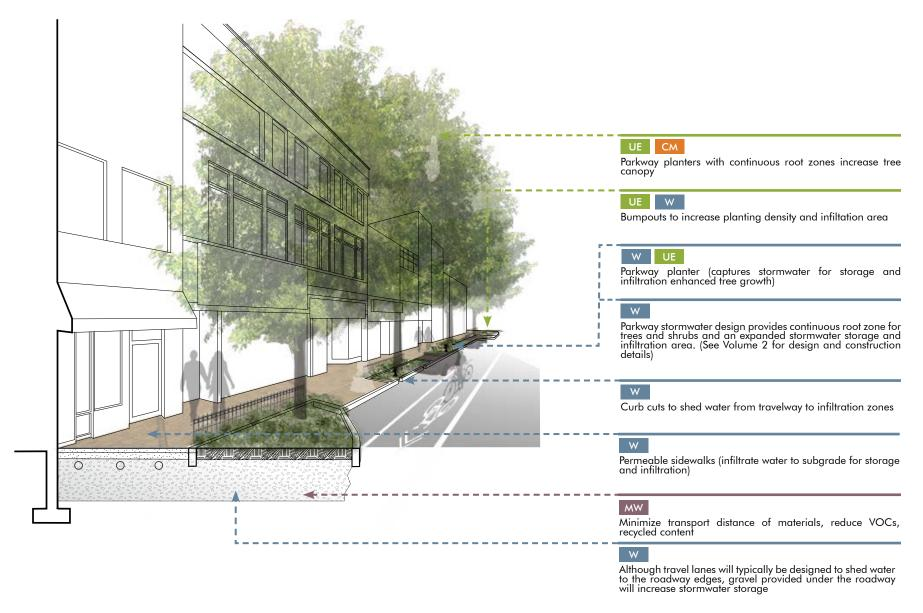


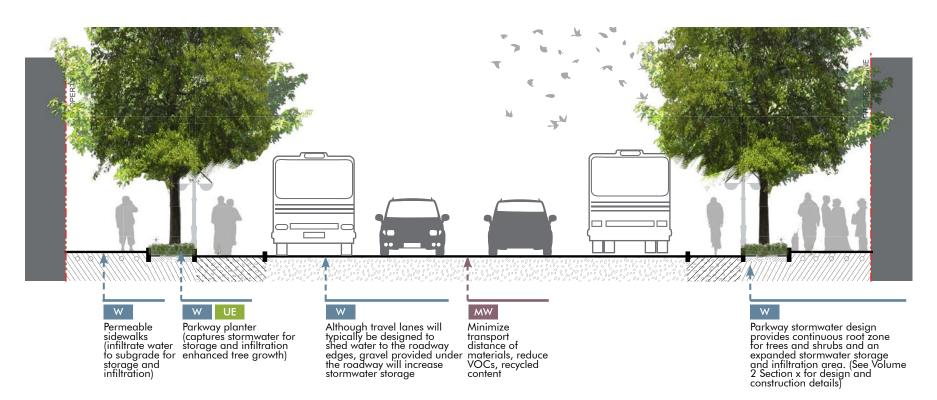
MAIN/COMMERCIAL STREET - BEFORE



MAIN/COMMERCIAL STREET - BEFORE

EXAMPLE 2: MAIN/COMMERCIAL STREET, 80 FOOT RIGHT-OF-WAY





MAIN/COMMERCIAL STREET - AFTER



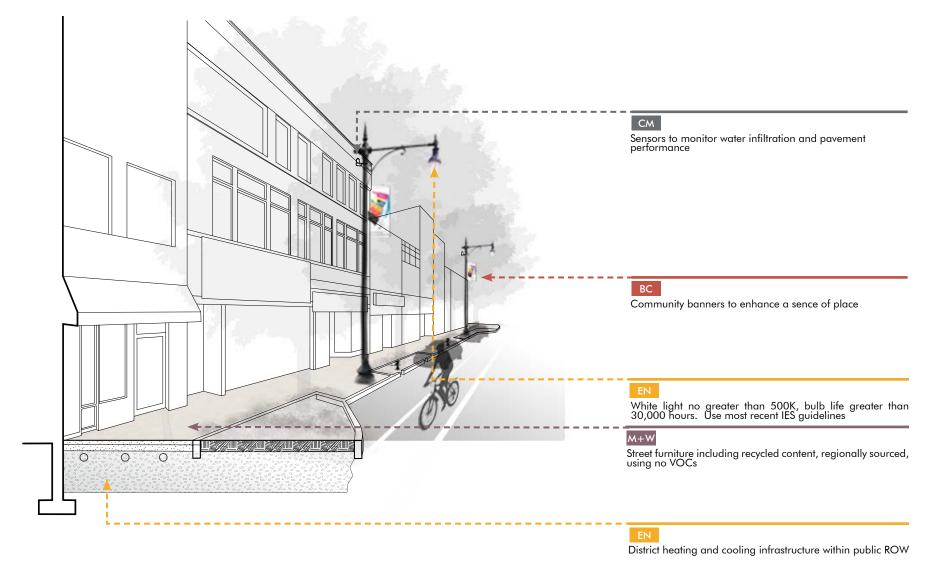


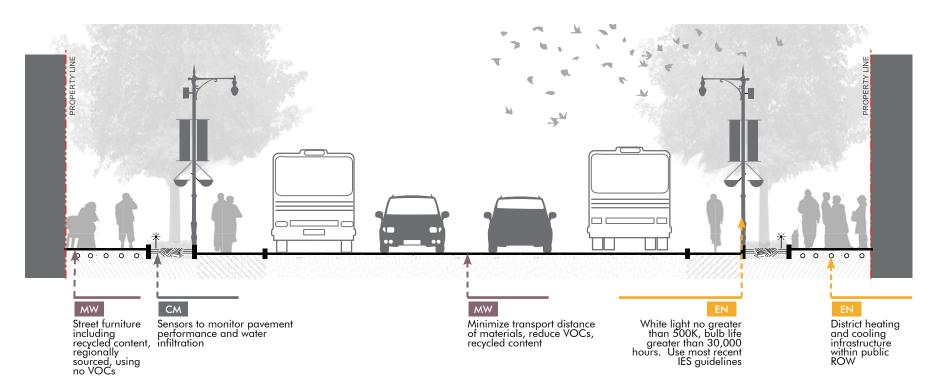


MAIN/COMMERCIAL STREET - PRECEDENTS

102

EXAMPLE 2: MAIN/COMMERCIAL STREET, 80 FOOT RIGHT-OF-WAY





MAIN/COMMERCIAL STREET - AFTER







MAIN/COMMERCIAL STREET - PRECEDENTS

EXAMPLE 3: THOROUGHFARE/MIXED-USE, 100' RIGHT-OF-WAY

This example illustrates strategies tailored for a thoroughfare in a mixed land-use typology. The example illustrates a complete reconstruction, to which a wide set of requirements apply. The surrounding land use, though, informs the strategies will apply those requirements. Given the surrounding land use, which is a lower density mix of industrial, residential, and commercial uses, and the type of travel volume more cars than pedestrians though with a bus rapid transit (BRT) stop the application of strategies to meet the requirements will need to balance priorities.

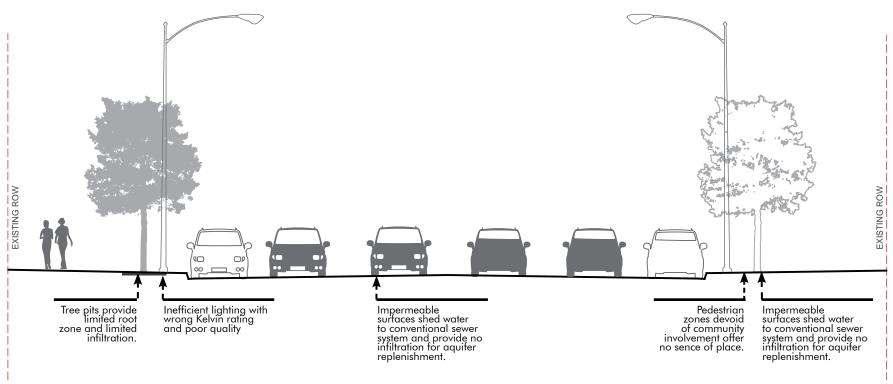
For example, soil data shows excellent soils, which indicates that a bioswale could be used effectively within the parkway, along with trees selected to tolerate bioswale conditions. Cool pavement strategies, including extensive tree planting in the sidewalk, will help to diminish the effect of the existing hot spot. The sidewalk realm also presents opportunities for placemaking and district identifiers at the BRT stop

Requirements of the project:

- 1. Capture stormwater and maximize infiltration (W1A, W2, W5, W6, W8)
- 2. Energy efficient lighting (EN1, EN2, EN3, EN4, EN7, EN8)
- 3. Sustainability Valuation applied (EC1)
- 4. Waste diversion during construction, and incorporation of cool pavement strategies and recycled materials (MW1, MW2, MW4, MW5, MW6, MW7, MW10, MW11)
- 5. Construction work follows requirements (CA1, CA2, CA4, CA5, CA6, CA7)
- 6. Increased plantings and trees (UE1, UE2, UE3, UE4, UE5, UE6, UE7, UE8, UE9)
- 7. Effective outreach, coordination, and education and incorporation of public art (PL4, PL5, PL6)
- 8. Commission special elements of the project, including permeable pavers, and monitor performance (CM1, CM2, CM3, CM4)

The design does this by:

- 1. Creating a bioswale median and increasing the infiltration area.
- Creating a continuous tree pit, with appropriate crossing spaces, to enable tree canopy that enhances cool pavement strategies.
- 3. Replacing adjacent sidewalk pavements with permeable pavers and using structural soil in the subgrade to infiltrate water and expand the root zone area.
- 4. Shedding water from travelway into infiltration areas.
- 5. Using recycled aggregates in pavements, as well as high albedo pavement.
- 6. Using lamps that meet IES standards and using cut-off fixtures.
- 7. Installing sensors to monitor pavement performance.
- 8. Developing a monitoring plan with adjacent property owners to maintain tree pits.
- 9. Using high albedo pavement in travelway, including the BRT running in outside lanes.
- 10. Incorporation of living walls into BRT shelter, and photovoltaics into the canopy.
- 11. Identifying locations for public art and education opportunities.



THOROUGHFARE STREET - BEFORE



THOROUGHFARE STREET - BEFORE

106

EXAMPLE 1: THOROUGHFARE/MIXED-USE, 100' RIGHT-OF-WAY



UE

Maximize plantings and tree canopy

BC

Effective outreach, coordination, and education

EN

Photovoltaics on bus canopies provide renewable energy source

UE

Maximize plantings and tree canopy

MW

Cool pavement strategies and recycled materials

W

Capture stormwater, maximize infiltration

W

Permeable protected bike lane and sidewalk surfaces





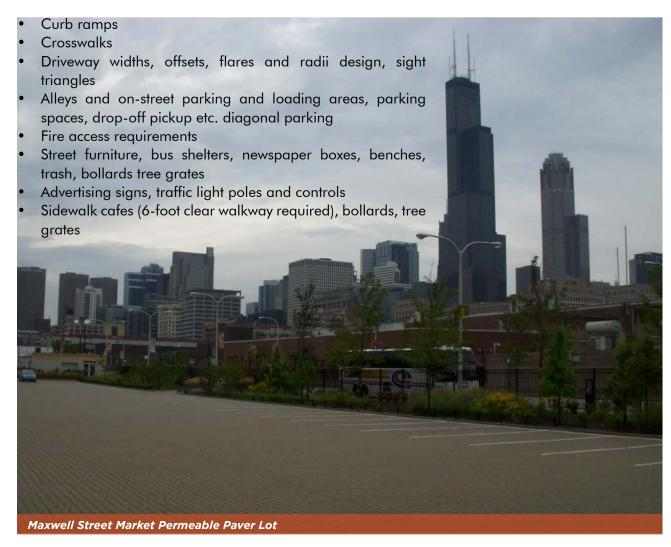





THOROUGHFARE STREET - PRECEDENTS

OTHER STREET DESIGN ELEMENTS

The following elements influence the potential for redesign. Some of them are a direct opportunity to redesign while others may be adjusted to accommodate a new feature:











4.5 USE OF THIS MANUAL

Within the city of Chicago, the "public way" is defined as city highways, streets, alleys, and public right-of-way dedicated or commonly used for utility purposes and water. CDOT manages and regulates the public way, and although CDOT performs the majority of work within the public way, many other private companies and public departments and agencies also work within this area.

The table below identifies the trial requirements by project type for sister departments, agencies, utilities, and private developers who work in the public way. Prior to formally adopting these requirements, CDOT will perform pilot studies with these organizations, incorporating their feedback and lessons learned before finalizing a mandatory set of requirements.

REQUIREMENTS

	Water	Materials & Waste	Energy	Urban Ecology	Commissioning & Maintenance
Department of Water Management					
Capital Water Projects	W1b, W2, W6, W7, W8, W9, W4	All Requirements, except W6			CM4
Capital Sewer Projects	W1b, W2, W6, W7, W8, W9, W4	All Requirements, except W6			CM4
Water Repair Projects	W7	All Requirements, except W6			CM4
Sewer Repair Projects	W7	All Requirements, except W6			CM4
Utilities	W7	All Requirements			CM4
PBC	W1b, W2, W6, W7, W8, W9, W4	All Requirements, except W6		All Requirements	CM4
СТА	W1b, W2, W6, W7, W8, W9, W4	All Requirements, except W6	EN1, EN2, EN4- EN8	All Requirements	CM4
Development Funded	W7, W8	All Requirements	EN1, EN2, EN4- EN8	All Requirements	CM4

CDOT The main audience for this manual is CDOT, so the use of this manual by CDOT will follow the process identified in Sections 4.1 to 4.3.

PRIVATE DEVELOPMENT Private developers within Chicago often perform work within the public way managed by CDOT. The scopes of work within the public way will vary based on the development proposal, but they will frequently include streetscape improvements.

Depending on the scope of work within the public way, the requirements outlined in Section 2.3 of this manual will apply to work performed by private developers within the public way. The developer will work with CDOT's Complete Streets director to establish the list of requirements that apply for each individual project

UTILITIES Utility agencies that service Chicago frequently require access to the public way, since many of their utilities are located below grade within the public way. Typical utilities include, but are not limited to gas mains and services; electrical manholes and conduits; telecommunication manholes and conduits; utility poles; and aerial cable television and telecommunications cables.

Depending on the scope of work within the public way, the requirements outlined in Section 2.3 of this manual will apply to work performed by utility agencies within the public way. The individual utility will work with CDOT's Complete Streets director to establish the list of requirements that apply for each individual project.

SISTER AGENCIES The City of Chicago has an established list of sister agencies that include the following:

- Chicago Public Schools (CPS)
- Cook County of Illinois
- Chicago Housing Authority (CHA)
- Chicago Park District (CPD)
- Chicago Transit Authority (CTA)
- City Colleges of Chicago (CCC)
- Metropolitan Pier & Exposition Authority (MPEA)
- Metropolitan Water Reclamation District of Greater Chicago (MWRDGC)
- Public Building Commission (PBC)

Depending on the scope of work within the public way, the requirements outlined in Section 2.3 of this manual will apply to work performed by sister agencies within the public way. The sister agencies will work with CDOT's Complete Streets director to establish the list of requirements that apply for each individual project.

GOVERNMENTAL AGENCIES

Governmental agencies include other federal and state agencies that are not considered sister agencies that perform work within the public way. Examples include the Illinois Department of Transportation, the Illinois Department of Natural Resources, and the U.S. Environmental Protection Agency.

Depending on the scope of work within the public way, the requirements outlined in Section 2.3 of this manual will apply to work performed by governmental agencies within the public way. The governmental agencies will work with CDOT's Complete Streets director to establish the list of requirements that apply for each individual project.

SISTERDEPARTMENTS Sisterdepartments include the many other departments with Chicago that perform work that affects the public way (e.g., Chicago Department of Water Management, Chicago Department of Housing and Economic Development, etc.).

Depending on the scope of work within the public way, the requirements outlined in Section 2.3 of this manual will apply to work performed by sister departments within the public way. The sister departments will work with CDOT's Complete Streets director to establish the list of requirements that apply for each individual project.




:1	Public Process and Professional Contributions	114
.2	On-going Committees	115
.3	Acknowledgements	116
.4	Task Force Members	117
	CDOT Sustainable Streets Design Guidelines Task Force Members	
	Stakeholder Organizations	
5.5	Glossary	120
5.6	Photo Credits	122

5.1 PUBLIC PROCESS AND PROFESSIONAL CONTRIBUTIONS

This document was produced and refined through workshops and discussions with CDOT project managers, agencies, non-profit organizations, and industry. Also, a series of public meetings were held that provided key public input into the document.



Peggy Notebaert Nature Museum January 29th



Center for Neighborhood Technology January 29th



Chicago Center for Green Technology January 30th



Chicago Metropolitan Agency for Planning, January 31st



Southeast Environmental Task Force, February 6th



Greater Auburn Gresham Development Corporation, February 7th

5.2 ON-GOING COMMITTEES

A series of committees have been identified to continue the refinement of the sustainable infrastructure process for CDOT. These committees will help to define additional CDOT policies related to sustainable infrastructure. These committees will review the commissioning data from new projects that follow these requirements and strategies and help to refine the existing requirements as a result of the data.

The committees organized for continuing work include:

Project Delivery, Documentation, & Tracking: This workgroup will clarify the proposed checklists, confirm the tracking process within the department, and confirm the appropriate project assignments for the requirements.

Policy Implementation: This workgroup will identify and clarify appropriate policies, refine policy language, and map out and initiate policy implementation

Data & Performance Metrics, Commissioning: This workgroup will coordinate with other groups and efforts to identify existing data sets and owners, confirm the access to data and clarify the best way to deploy within the department, ensure the data is easily accessible, clarify performance metrics for requirements, and develop the process for commissioning data to be fed into and inform future design processes.

Outside Stakeholder: This workgroup will confirm appropriate submittals and the process for accommodating requirements among private developers and other agencies and departments, confirm specific projects to pilot the requirements, and develop a process to clarify projects that must adhere to the guidelines.

Specifications & Details: This workgroup will determine which of the department's standard specifications need to be revised, develop a list of proposed revisions and initiate the revision process, determine which standard drawings need revision and initiate those revisions, and identify near-term opportunities for the inclusion of specifications.

5.3 ACKNOWLEDGEMENTS

In addition to the Task Force mentioned above, CDOT would like to thank the many dedicated staff and members of the professional community and interested citizens who contributed to the success of this document.

ACKNOWLEDGEMENTS Rahm Emanuel, Mayor Gabe Klein, CDOT Commissioner

CDOT Project Managers Gerardo Garcia David Leopold

CDOT Contributors
Janet Attarian

Consultant Team
Parsons Brinckerhoff
Conservation Design Forum
Site Design Group, Ltd.
Metro Strategies

5.4 TASK FORCE MEMBERS

CDOT SUSTAINABLE STREETS DESIGN GUIDELINES TASK FORCE MEMBERS

Michael Alvino Jay Behnke Michael Berkshire Deeta Bernstein Scott Bernstein Karen Bielarz Andrew Billing Dan Burke Suzanne Carlson Tom Carney William Cheaks Josh Ellis Doug Farr Mark Fornaciari John Fortmann Steve Gillen Jon Grosshans Zubair Haider	Agency CLOCC State Testing/IRTBA Chicago Housing and Urban Development PBC CNT LAW Water CDOT - Engineering CDOT- Project Development CDOT in house construction MPC Farr & Assoc CDOT In-house Construction IDOT Bureau of Local Roads and Streets Tollway EPA Region 5 IDOT: Bureau of Local Roads and Streets	Name Mark Maloney Joe McCarthy Marty Mele Bob Myers John Murray Bob Newport Marisa Novara Sid Osakada Karl Peet Melinda Pruett-Jones Robert Richardson John Sadler Christina Schroeder Julian Silva Peter Skosey David St. Pierre Mason Throneberg Tom Van Dam	Agency City of Chicago Dept. of Streets & San; Forestry Pan Oceanic Engineering CDOT - DEO MWRD EPA Region 5 MPC Sewer CTA Chicago Wilderness CDOT- Engineering MWRD CDOT- Engineering MPC Executive Director, MWRD Ch2MHill CTL Group
	EPA Region 5	9	Ch2MHill
Benet Haller	DHED	Rick Wanner	IDOT - Landscape Architect
Luann Hamilton Aaron Joseph	CDOT - Project Development	Karen Weigert Maureen West	City of Chicago Mayor's Office CDOT-Project Development
Gabe Klein Aaron Koch	CDOT - Commissioner and Honorary Chair	Sean Wiedel Cindy Williams	CDOT - Commissioner's Office CDOT - Senior Project Director
Scott Kubly	CDOT	Nancy Williamson	IDNR Green Cities Campaign Manager
Paul Lippens Amy Malick	Active Transportation Alliance Aviation/O'Hare - Dep Commr Sustainability	Ryan Wilson John Yonan Chris Holt	CNT Cook County IDOT

STAKEHOLDER ORGANIZATIONS

2im

49th Ward Green Corps

Active Transportation Alliance

AIA Chicago

Alliance for a Greener South Loop

Alta Manu

AAA Engineering

APA Chicago

ASCE Illinois

ASCE TD & I Chair

ASCE Sustainability Committee

Bigane Paving

Black Contractors United

Camiros Cannon

CBBEL

Portland Cement Association

Ch2MHill

Chicago Botanic Gardens Chicago Loop Alliance

Chicagoland Chamber of Commerce

Ciorba CMAP

Center for Neighborhood Technology (CNT)

CNU

Huff & Huff

Hyde Park Community Council

CTE DHED

Edgewater Environmental Sustainability

Project

FHWA Resource Center

Friends of the Parks

Federal Transit Authority (FTA)

Garfield Park Conservatory Alliance (NCP)

Green Leaf Advisors

HACIA/Hispanic American Construction

Industry Association

HDR

Illinois Department of Transportation (IDOT)

Infrastructure Engineering

IRTBA

Knight Engineers & Architects

KSA Lighting

Logan Square Neighbors Association

Morton Arboretum

National Complete Streets Coalition Complete Streets Coalition consultant

Northwestern Openlands Ozinga

Patrick Engineering

PBC/Cannon
Purdue University

Philips Pizzo

Southeast Environmental Task Force

Stanley Consultants

Studio Gang Terra Engineering The Care of Trees

T.Y. Lin International Group

University of Illinois at Chicago (UIC)

Unilock

University of Chicago University of Michigan

UrbanLabs

USDA USGS

Vulcan Materials

WES Landscape Architects

Wicker Park/Bucktown Chamber of

Commerce

Wight & Company

Will Group

WRD Environmental Hoerr Schaudt Design

Loyola

F H Paschen, SN Nielsen & Associates

Civiltech Enginering K-Five Construction

Chicago Testing Laboratory

HNTB Corporation

Alfred Benesch & Company
Gallagher Asphalt & Company

V3 Companies of IL

James McHugh Construction Thomas Enginering Group Trice Construction company

Ciorba Group

STV Inc.

Autumn Construction Services

Burns & McDonnell Kiewit Infrastructure Aldridge Electric Prairie Materials

Rubinos and Mesia Engineers

STATE Testing OMEGA

Regina Webster & Associates

Stanley Consultants

DuSable, Inc.

Special Thanks to the Following Organizations for Volunteering Their Time and Efforts at the Outreach Events

Center for Neighborhood Technology (CNT)
Illinois Road & Transportation Builders Association (IRTBA)
Peggy Notebaert Nature Museum
Center for Neighborhood Technology
Chicago Center for Green Technology
Chicago Metropolitan Agency for Planning
Southeast Environmental Task Force
Greater Auburn Gresham Development

5.5 GLOSSARY

Bioswales: Bioswales are landscape elements that remove silt and pollution from surface runoff water. From: http://en.wikipedia.org/wiki/Bioswale

Combined Sewer Overflows (CSOs): Combined Sewer Overflows (CSOs) are part of a Combined Sewer system that collects waste water and storm run offs and takes them to a water treatment facility. However when the water entering the sewers exceeds the combined sewer's capacity, the CSOs divert the excess water directly to a body of water. This untreated water can pollute our waters and environments. From: http://www.epa.ohio.gov/dsw/cso/csoindex.aspx

Life Cycle Cost: The amortized annual cost of a product, including capital costs, installation costs, operating costs, maintenance costs, and disposal costs discounted over the lifetime of the product.

Permeable: Permeable pavement allows stormwater to be filtered as it goes through the pavement's surface.

Post-Consumer Recycled Content: Post-consumer material is material or finished product that has served its intended use and has been discarded for disposal or recovery, having completed its life as a consumer item.

Pre-Consumer Recycled Content: Pre-consumer material is material diverted from the waste stream following an industrial process, excluding reutilization of materials such as rework, regrind, or scrap generated in a process and capable of being reclaimed within the same process. Synonyms include post-industrial and secondary material.

Recycling: The series of activities—collection, separation, and processing—by which products or other materials are recovered from the solid waste stream for use in the form of raw materials in the manufacture of new products other than fuel for producing heat or power by combustion.

Renewable Energy: Energy resources such as wind power or solar energy that can be produced indefinitely without being depleted.

Sustainability Valuation: Sustainability Valuation is a way to assess sustainability performance through values and opportunity costs rather than burdens. This incorporates environmental costs and benefits in dollars to make a cost-benefit ratio. From: SUIG presentation http://en.wikipedia.org/wiki/Sustainable_Value & SUIG presentation

Sustainability: Sustainability is the capacity to endure. Practical application of sustainability thinking recognizes how current decisions affect the capacity of current and future generations to lead healthy and rewarding lives.

Sustainable Transportation: Transportation that does not rely on the use of fossil fuels.

Sustainable Urban Infrastructure Guidelines (SUIG): The Sustainable Urban Infrastructure Guidelines and Policies is a document by the Chicago Department of Transportation (CDOT). It is to aid in the integration of sustainability into planning, design, construction and maintenance. From: SUIG Presentation

5.6 PHOTO CREDITS

Cover Photos

Front - Rodger's Park Streetscape

Back - Rodger's Park Streetscapez

Chapter Cover Photos:

Chapter 1 - Western Avenue Rain Garden

Chapter 2 - Maxwell Street Market

Chapter 3 - Infiltration Swale along Cermak Road

Chapter 4 - Water Feature at Juarez High School

Chapter 5 - Cermak Streetscape planters in Autumn

All photography has been provided by Chicago Department of Transportation, Parson's Brinckerhoff, and Site Design Group except the following:

Google Street View

Page 95, 99 and 105 (existing conditions photos)

