



CHICAGO PLAN COMMISSION Department of Planning and Development

Project Name: Woodlawn Plan Consolidation Report

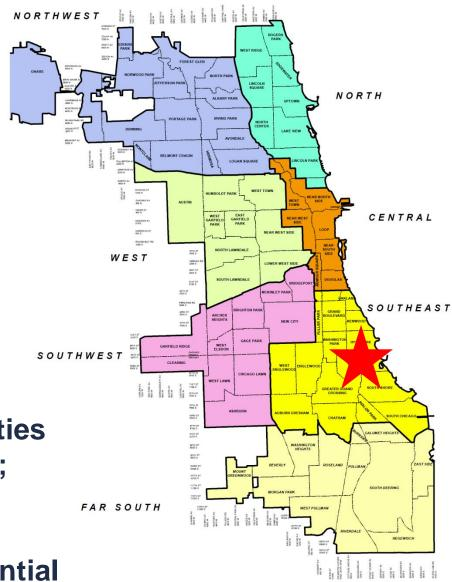
Project Address/Ward: Woodlawn Community Area (5, 20)

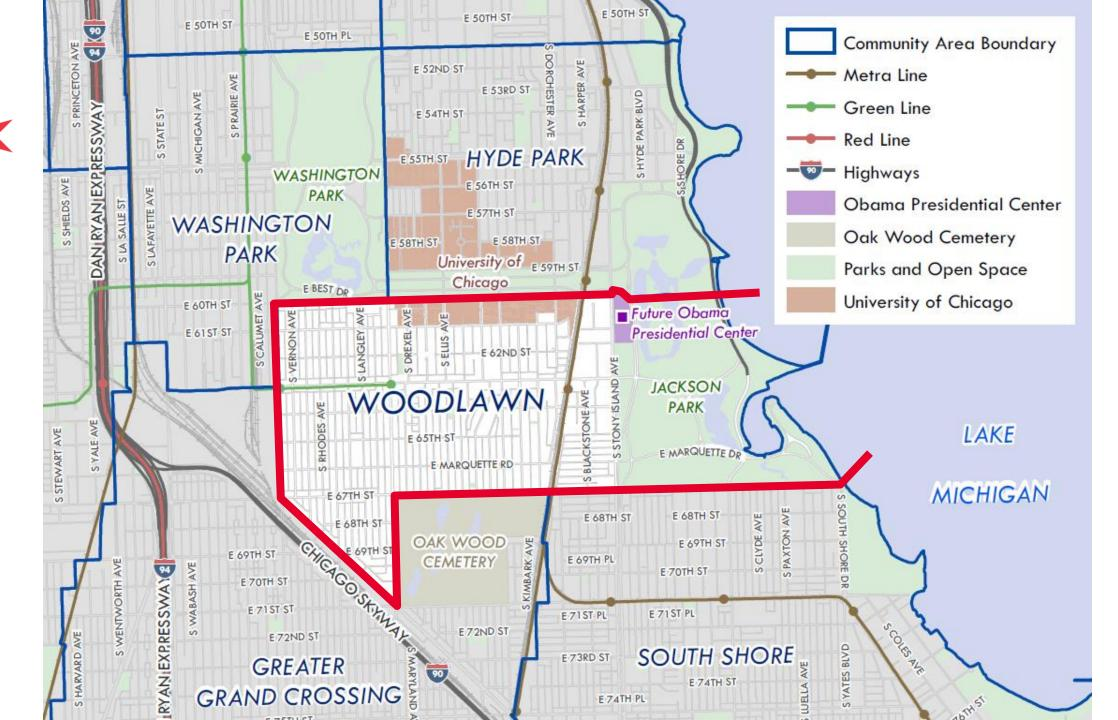
Applicant: Department of Planning and Development



X Community Area Snapshot


- Adjacent to University of Chicago and site of future Obama Presidential Center
- 23,268 residents, down 3% from 2010
- Median household income \$25,122 (city \$52,497)
- Increase in renovation and new construction activities since 2010 (total permit volume up 6.7% (city 2.8%); residential transaction value up 9.1% (city 7.5%)
- Diverse mix of land uses, but predominantly residential







More than one dozen plans and studies have been developed for Woodlawn since 2000.



2005



2016






Florid Odrago (a nation 4 of Samo) 5 Text control (a)

CONTRACTOR OF STREET

2015








ABSTRAC

The same arrowed with offering through a facility and an important process of the control of the

By Thomas Smith, Wash Language Melling Suiter.

2018




AECOM

2014

THE WOODLAWN
HOUSING DATA PROJECT
SUMMARY REPORT

SEPTEMBER 2019





WOODLAWN PLAN CONSOLIDATION REPORT



Updates/Changes

- Integrated 2019 WECAN report
- Included table of what has been accomplished to-date
- Expanded housing policy and goals section

HOUSING DATA PROJECT SUMMARY REPORT



	HOUSING
RECOMMENDATION	ACTIONS TAKEN
Encourage Home Ownership	Renew Woodlawn Homeownership Program
	Woodlawn PEAR (Preservation of Existing Affordable Residences) Porgram, Troubled Housing Initiative (TBI)
Expand Supply of Mixed Income Housing Options	Development of Woodlawn Station, Trianon Lofts
Expanded Housing Types/Choices	Development of Grove Parc Plaza, Woodlawn Park
Implement Inclusionary Zoning Strategies	Upcoming housing development and form-based code / zoning overlay district
Improved Access to Resources	Woodlawn Resource Center located in the Burnham at Woodlawn Park (POAH)
	Extensive renovation and new construction taking place, nearly 500 permits given out annually for redevelopment of vacant/infill lots.
Target Existing Residents over Investors	Programs emphasizing local hiring/ownership in contracting and development.
	COMMERCE
RECOMMENDATION	ACTIONS TAKEN
Central Shopping District	Development of Woodlawn Station
Create a food "scene" and skill sets	Limited new restaurant/skills training activity
Develop live / work / incubator spaces	Sunshine Enterprises
Expanded entertainment options	N/A
	New full service grocery store at 61st and Cottage Grove; upcoming retail at 63rd and Cottage Grove
Healthy food / full service grocery	New full service grocery store at 61st and Cottage Grove
	New commerical construction at 63rd and Cottage Grove, planning in progress for Washington Park Bank site
	PHYSICAL REALM
RECOMMENDATION	ACTIONS TAKEN
Community gardens / urban agriculture nursereis	62nd Street Community Garden
Community space	Improvements to Huckleberry Park
Improved linkages	N/A
New playground / open space	??
rvew playground / open space	





X Investment Addressing Past Plans

- Millions in housing investment through **POAH and Renew Woodlawn**
- Jewel-Osco at 61st and Cottage Grove
- NOF grants awarded to 4 local businesses
- Public art on Metra viaducts and other **locations**









Investment Addressing Past Plans

HOUSING	
Goal or Recommendation	Actions Taken To-Date
Encourage Home Ownership	Renew Woodlawn Homeownership Program
Encourage Reinvestment in Rental Housing	Woodlawn PEAR (Preservation of Existing Affordable Residences) Porgram, Troubled Housing Initiative (TBI)
Expand Supply of Mixed Income Housing Options	Development of Woodlawn Station, Trianon Lofts
Expanded Housing Types/Choices	Development of Grove Parc Plaza, Woodlawn Park
Implement Inclusionary Zoning Strategies	Upcoming housing development and form-based code / zoning overlay district
Improved Access to Resources	Woodlawn Resource Center located in the Burnham at Woodlawn Park (POAH)
Redevelop Vacant Buildings / Infill Lots	Extensive renovation and new construction taking place, nearly 500 permits given out annually for redevelopment of vacant/infill lots.
Target Existing Residents over Investors	Long-term homeowner home improvement grants via Woodlawn TIF, preference for local labor and developers in city-led development

COMMERCE

Goal or Recommendation	Actions Taken To-Date
Central Shopping District	Development of Woodlawn Station and upcoming development at 63rd and Cottage Grove
Create a food "scene" and skill sets	
Develop live / work / incubator spaces	Sunshine Enterprises
Expanded entertainment options	
Expanded neighborhood-serving convenience retail	New full service grocery store at 61st and Cottage Grove and upcoming retail at 63rd and Cottage Grove
Healthy food / full service grocery	New full service grocery store at 61st and Cottage Grove
Redevelop vacent buildings / infill lots	New commerical construction at 63rd and Cottage Grove, planning in progress for Washington Park Bank site

PHYSICAL REALM

Goal or Recommendation	Actions Taken To-Date
Community gardens / urban agriculture nursereis	62nd Street Community Garden, 65th and Woodlawn Community Garden, and others
Community space	Improvements to Huckleberry Park
Improved linkages	
New playground / open space	
Streetscape Improvements	









X Community Outreach

- Past plans already reflect extensive community engagement
- 1Woodlawn subcommittee meetings in 2018 and early 2019
- Housing working groups in late 2019
- Public open house on January 30, 2020 more than 200 attendees
- Extended public comment period
- Attended Woodlawn Community Summit on March 7, 2020









X Planning Context

Figure 2.1: Housing and Affordability Goals in Past Plans and Studies

Rebuilding Corridor Woodlawn Woodlawn Woodlawn Ahead of the Development Housing Data **Master Plan** 2025 Gentri-Initiative Project fication Protect lower income households from displacement Expand the supply of mixed income housing Encourage reinvestment in existing housing Expand housing types and choice to support a diversity of households Target existing residents over investors to build local wealth Improve access to housing Redevelop and buildings

Figure 2.2: Commerce Corridor Goals in Past Plans

	Rebuilding the Village	63rd Street TOD Study	63rd/Cottage Grove Retail Analysis	Sprint 2017: Restitching Woodlawn	Woodlawn 2025	Corridor Development Initiative
Central shopping district						
Create a food "scene" and skill sets						
Develop live/work or incubator space						
Expand entertainment options						
Expand neighborhood- serving retail						
Healthy food options						
Redevelop vacant lots and buildings						

Figure 2.3: Open Space and Physical Realm Goals in Past Plans

	•	-				
	Rebuilding the Village	63rd Street TOD Study	63rd/Cottage Grove Retail Analysis	Sprint 2017: Restitching Woodlawn	Woodlawn 2025	Corridor Developmen Initiative
Community gardens / urban agriculture / nurseries						
Community space						
Improved linkages (bike, pedestrian, etc.)						
New playground and/or open space		•			•	
Streetscape improvements						





X Dept. of Housing Efforts

- **Engaged community on goals around** housing affordability and ownership
- Conducted working groups in fall 2019 with residents/stakeholders
- **Developing policy and programs to** address housing concerns
- Added housing goals and programs to final Report









expand local ownership and neighborhood retail





Re-establish 63rd as a neighborhood center


WOODLAWN CONSOLIDATION REPORT

COMMON THEMES



Improve conditions of the public realm








REPORT RECOMMENDATIONS



Target greater density along 63rd Street, around CTA stations, and at the Metra Station



2 Vision for future density with the community east of the Metra tracks, along Stony Island Ave, and at former school sites



3 Preserve the existing character of neighborhoods by developing vacant residential city-owned lots similar to existing zoning



4 Target and coordinate city resources to support local business development



5 Identify open space opportunities in the southwest in coordination with NeighborSpace and Park District

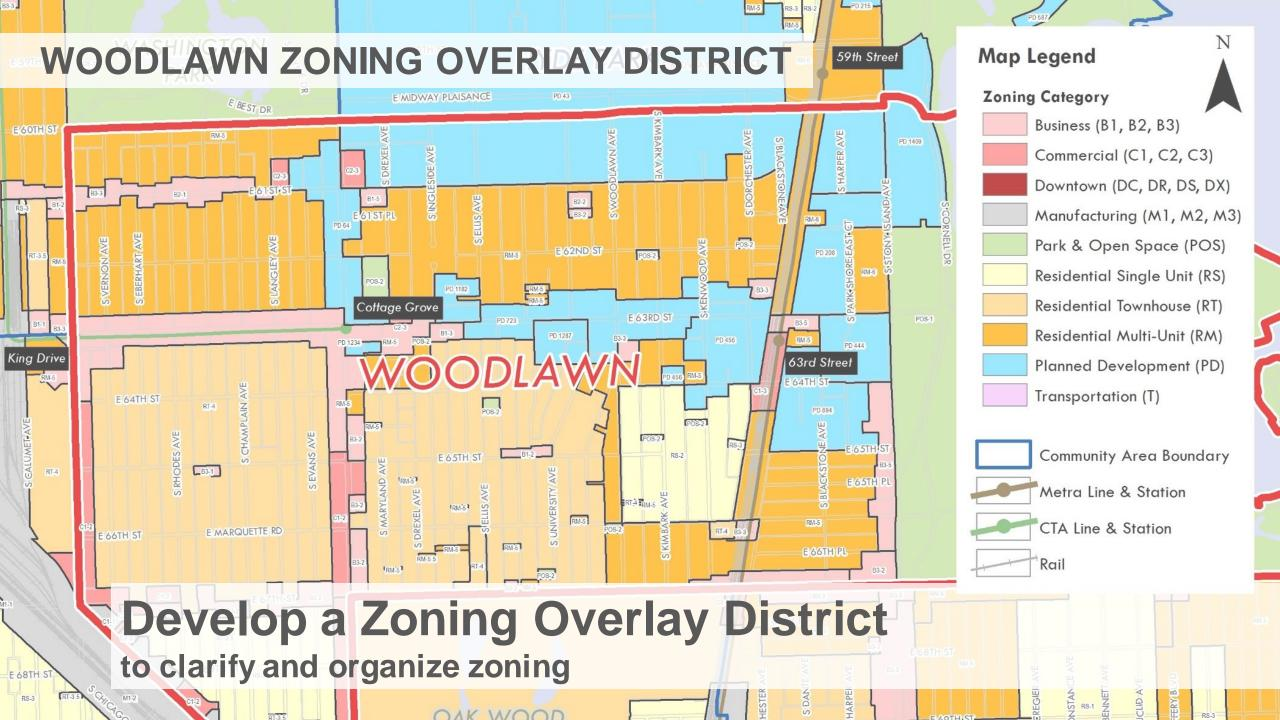




6 Scope potential streetscape improvements along 63rd Street in coordination with CDOT

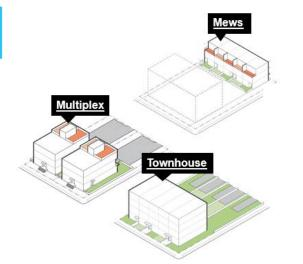


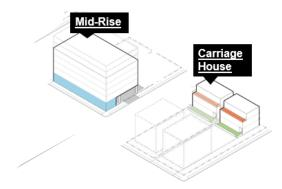
IMPLEMENTATION

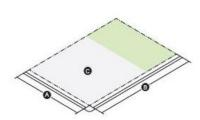




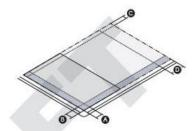
2. Building Placement (See Sec. 61-11-409 (c))







Required Street Frontage	A or B Street
Required Street Frontage	A OI B SIFEE
Lot Dimensions	
Width	50' min
Depth	85° min
Lot Development	
Building Coverage	no max



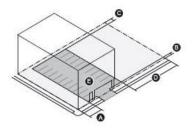
Building Setbacks			
A Primary Front Setback ¹	0' min	10' max	
Chrysler Service Dr.	25' min	35' max	
Secondary Front Setback ¹	0' min	10' max	
Side Setback	-		
A Street	0'1	min	
B or C Street	5' 1	min	
Rear Setback	20'	20' min	

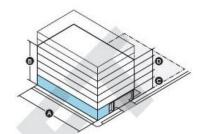
¹ See Sec. 61-11-409(c).4 Contextual Front Setbacks

Detroit Zoning Ordinance (11/02/18)



4. Building Standards (See Sec. 61-11-409 (d))





Parking Setbacks		Mas
A Primary Front Setback	20° min	
B Secondary Front Setback	20' min	0
Side Setback	0' min	0
Rear Setback	0' min	(
		1

Parking Ratio	
Parking Spaces	
Residential	0.5/DU min
Commercial and Other Uses	1.5/1000 sf min
Food and Beverage Service	1.5/500 sf min

arking Access	
Abutting an Alley	Preferred
Primary Frontage	Not Allowed
Secondary Frontage	B or C Street Only
Vehicular Entrance Width	24' max

Perimeter Definition (See Sec.	81-11-411)	
Side & Rear Fencing or Hedge Row	Require screenin	
Fence or Hedge Height	4' min	6' max

min	
200' max	
7 max	
min	
10' min	
max	

² See Sec. 61-11-409(d).7 Contextual Height and 61-11-409(d).8 Additional Story Allowance

Fenestration		
Ground Story Fenestration	0.	2
Residential	20% min	70% max
Commercial	70% min	
Upper Story Fenestration	20% min	70% max
Blank Wall	20° max	

Use & Occupancy	
Outdoor Amenity Space	1/DU min

Detroit Zoning Ordinance (11/02/18)

27

Develop a form-based code

to guide physical form of new development to create a vibrant community



		Housing Goal	Existing or <i>Potential New City Program(s)</i>
	1	Protect existing residents from displacement	PEAR: The Preservation of Existing Affordable Rental program helps existing apartment building owners refinance their mortgage to retain tenants and keep rents affordable. Tenant Right of First Refusal, which gives renters the right of first refusal if a landlord seeks to sell his/her building. Long-Term Homeowner Repair Grant Program, which provides grants for home repairs. Chicago Low income Housing Trust Fund, assists residents living in poverty, with incomes not exceeding 30% of area median income, by providing secure, safe, sound and affordable housing. Chicago Community Land Trust (CCLT), provides working individuals and families with opportunities to purchase homes of their own at prices they can afford.
	2	Create new rental and for-sale housing opportunities that are affordable to residents with various incomes	City-owned land for development of rental units. City-owned land for development of for-sale units. Renew Woodlawn, a for-sale program to renovate existing 1-2 unit homes. Loan Fund to help create new housing units by rehabilitating vacant buildings.
	3	Ensure that existing housing stock offers quality housing for residents	Design Guidelines and a zoning overlay district, which would require all developments on city-owned land to follow design guidelines and to be in accordance with community plans.
	4	Promote housing options to support equitable and inclusive income diversity in Woodlawn	The ordinance includes various housing programs to support residents with incomes that can range from very low to moderate.
	5	Support economic development opportunities	Enhanced local hiring requirements that would require enhanced local hiring for residential developments that receive city land and an open selection process.







Next Steps

- Begin implementation of zoning overlay district
- Launch broader engagement efforts to engage diverse voices and communities
- Visioning around decommissioned schools and commercial corridors
- Engage consultant for initial info gathering and analysis
- Continue coordination with Department of Housing





