



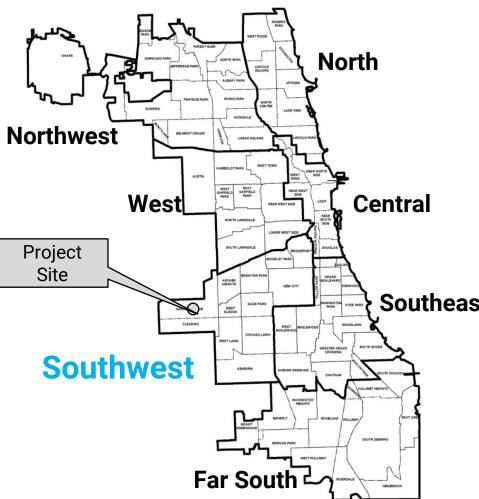
CHICAGO PLAN COMMISSION Department of Planning and Development

INDUSTRIAL CORRIDOR MAP AMENDMENT 4401-4431 S. KNOX (22nd Ward) ALD. MICHAEL RODRIGUEZ

Community Area Snapshot

COMMUNITY AREA INFORMATION:

- Garfield Ridge Population: 35,439
- Number of Households: 12,236
- Average Household Size: 2.9
- 20% ages 5 to 19
- 20% ages 35 to 49
- 21% ages 50 to 64
- 42% White, 51% Latino, 5% Black, 1% Asian
- Neighborhood of single-family homes on western boundary of city, originated from industrial development in and around the area.





Proposed ICMA: 4401-4431 S. Knox re-mapped to RS-2, Residential, Single-Unit (Detached House) District

Address: 4401-4431 S. Knox Avenue

Ward / Alderman: 22/Rodriguez

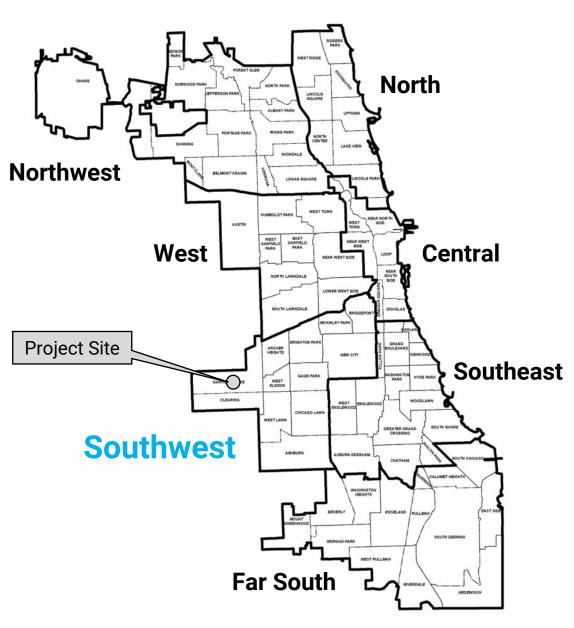
Community Area: Garfield Ridge

INVEST S/W: NO

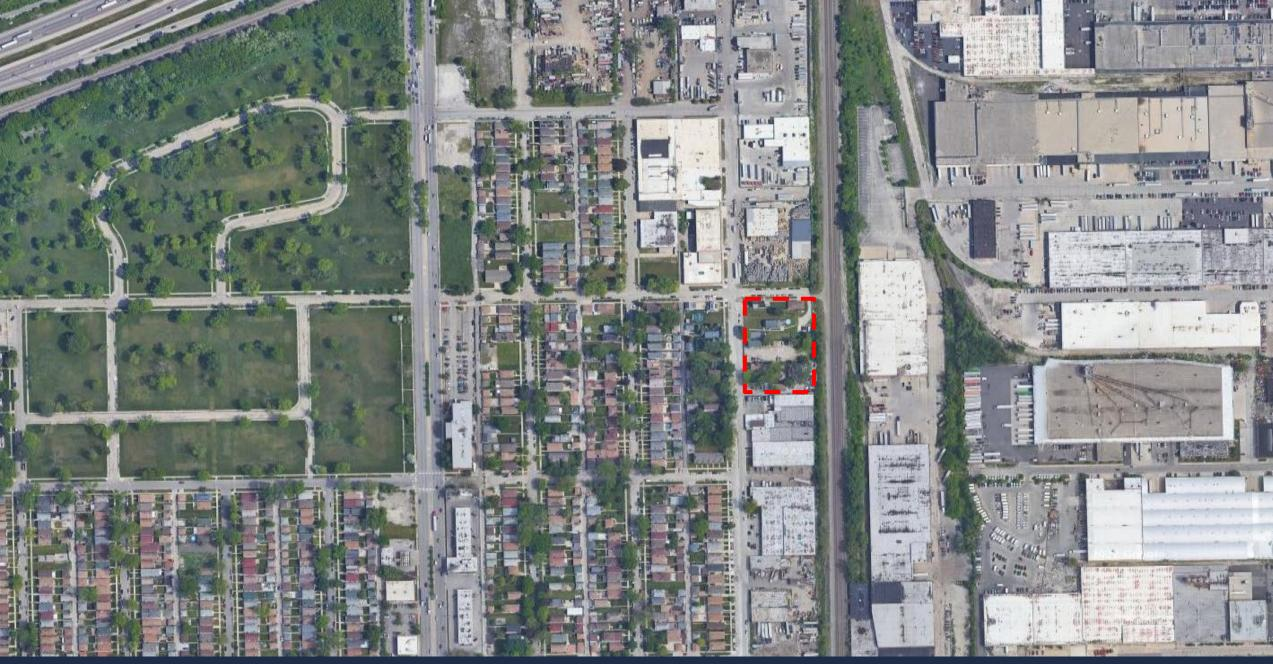
TIF: Midway Industrial Corridor TIF

Site Area: 1.78 acres

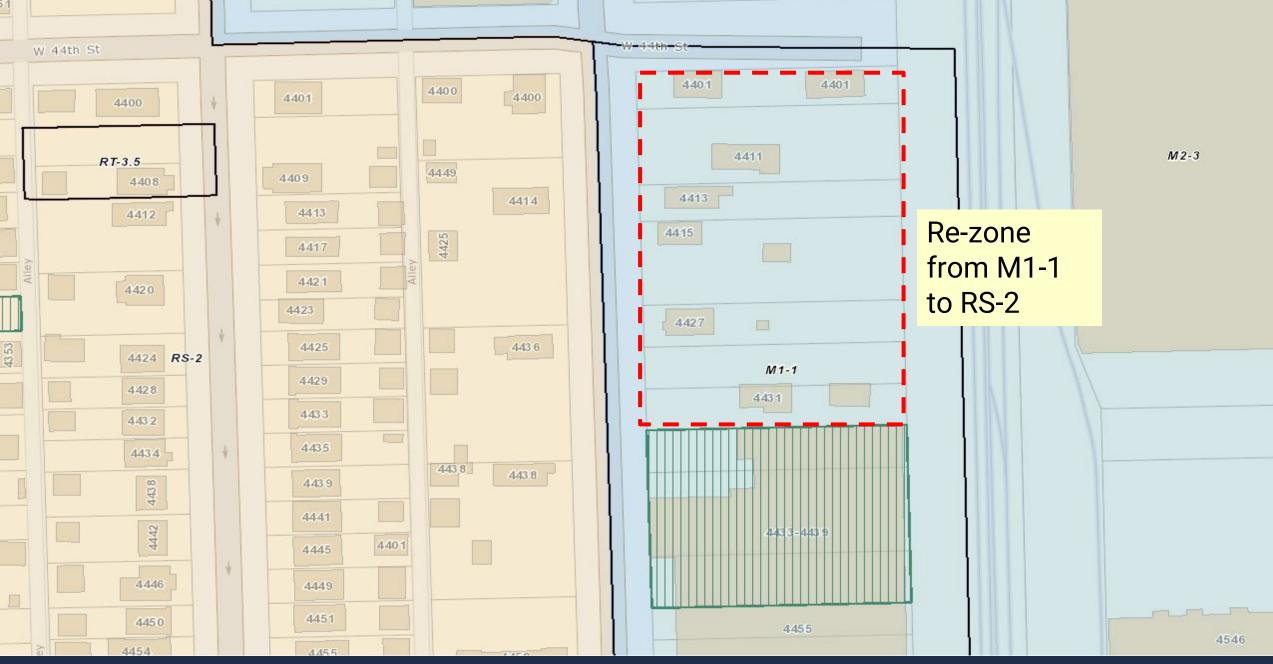
Current Zoning: M1-1; Stevenson Industrial Corridor



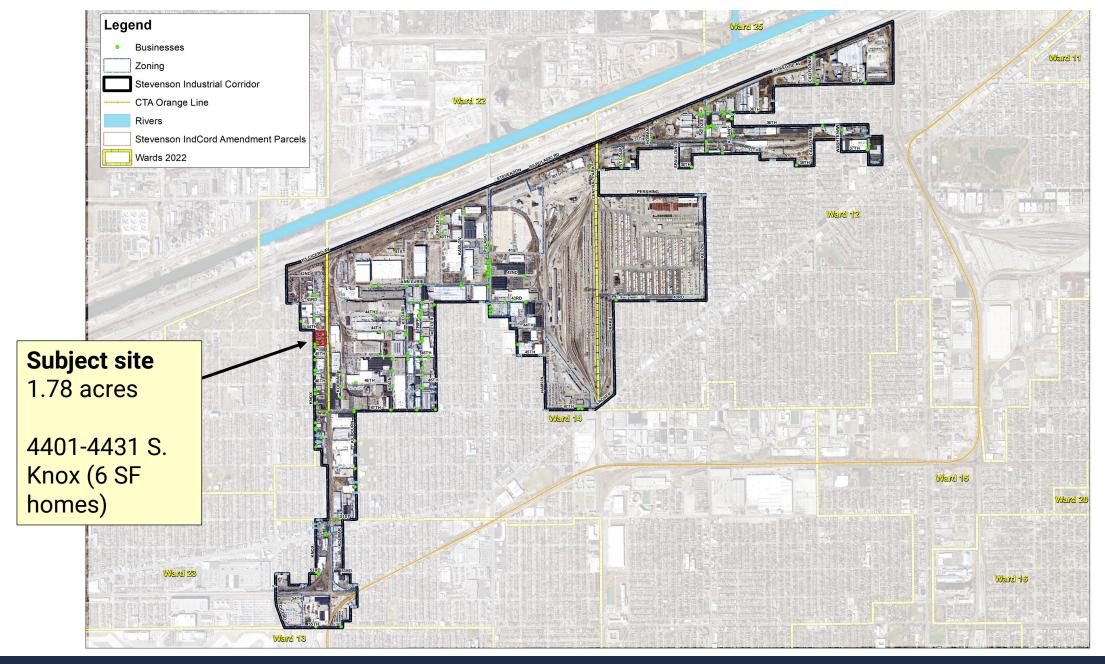
PROJECT OVERVIEW




SITE CONTEXT PLAN



EXISTING ZONING MAP



STEVENSON INDUSTRIAL CORRIDOR MAP



PEDESTRIAN CONTEXT



STREET VIEW OF 4400 S. KNOX



STREET VIEW OF 4400 S. KNOX



CPC approval of Industrial Corridor Map Amendment

Followed review by the Committee on Zoning, Landmarks and Building Standards