



CHICAGO PLAN COMMISSION Department of Planning and Development

LAKEFRONT PROTECTION ORDINANCE APPLICATION #747 425-475 E. CHICAGO RIVERWALK (SOUTH) (42ND Ward) URBAN KAYAKS LLC


August 20, 2020



X Community Area Snap Shot

COMMUNITY AREA INFORMATION:

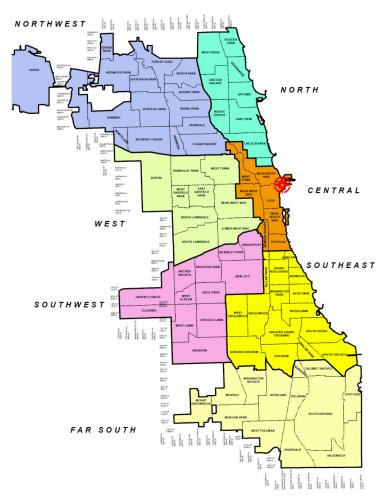
Loop Community Area

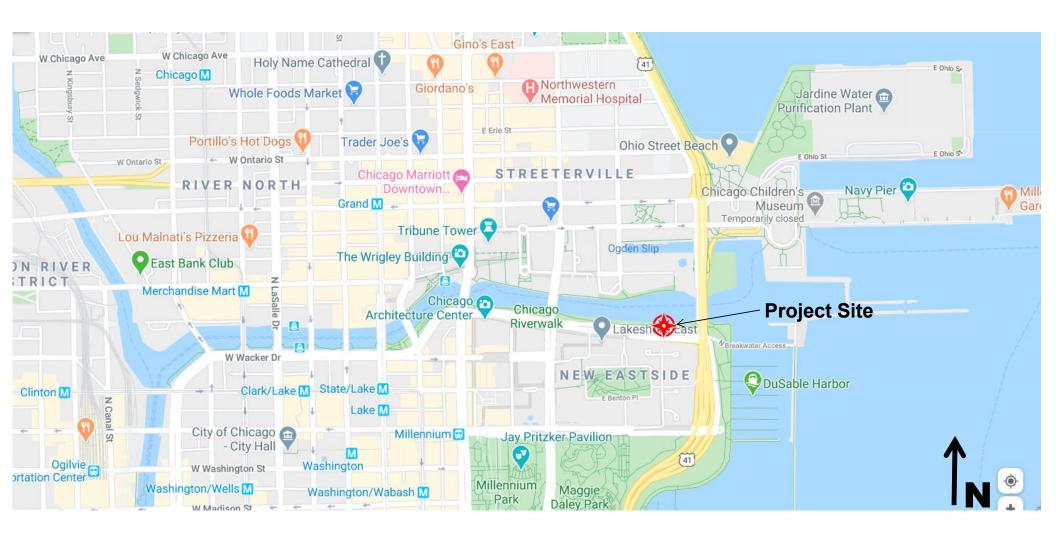


Central Area Action Plan 2009

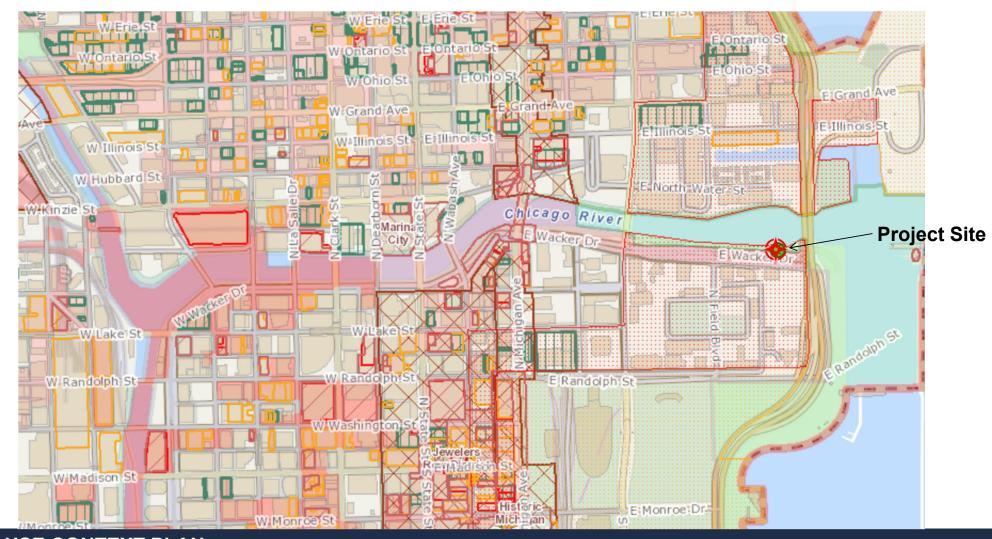


Chicago Riverwalk





SITE CONTEXT PLAN




LAND USE CONTEXT PLAN



AERIAL VIEW

Chicago Riverwalk Context Images



Riverwalk South Bank at N. Michigan Avenue







Riverwalk South Bank at N. Michigan Avenue

Riverwalk South Bank at N. Columbus Drive

X Urban Kayaks Existing Facility



View west from N. Lake Shore Drive



View east from N. Columbus Drive


***Project Timeline + Community Outreach**

- 10-Year License Agreement Approved by City Council: 2018
- Coordination with AIS, CDOT, DOB, DPD, Harbor Master, Fire & MOPD
- Coordination with Alderman Brendan Reilly (42nd Ward)
- Building Permit Application Filing: April 2020
- LPO Filing: July 22, 2020


X Urban Kayaks Proposed Project






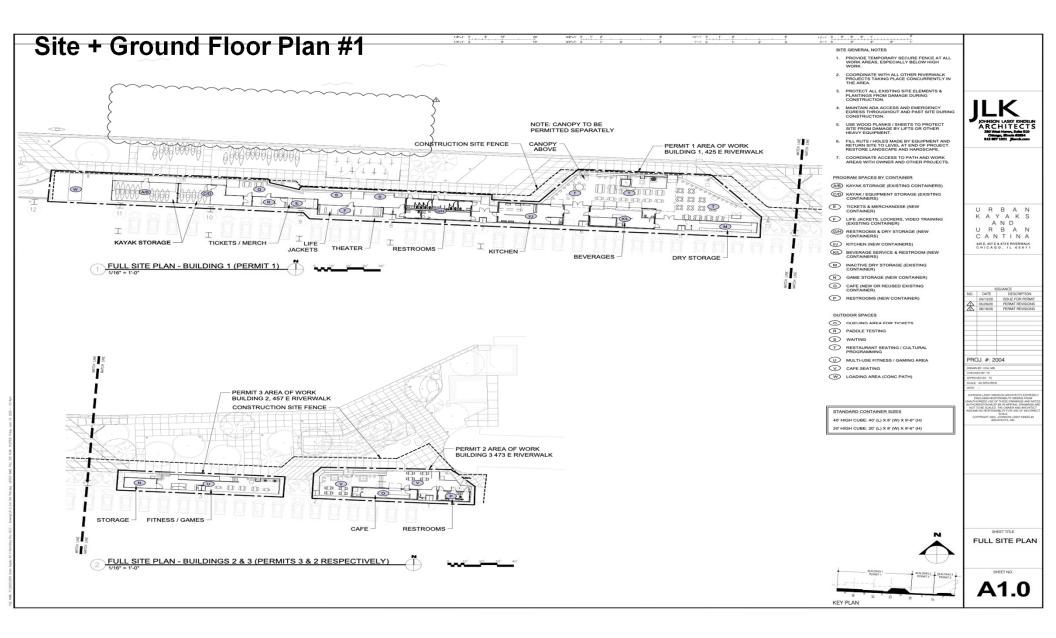


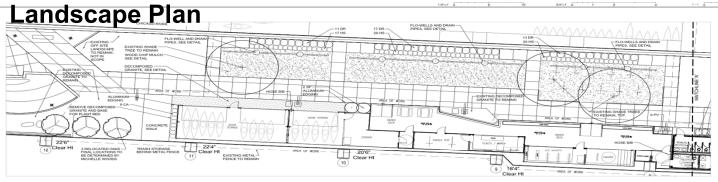




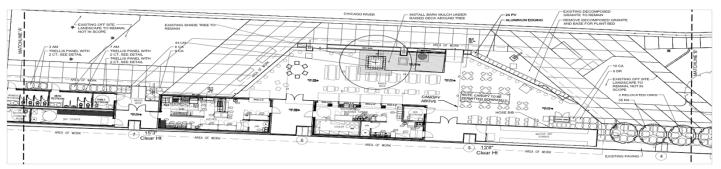




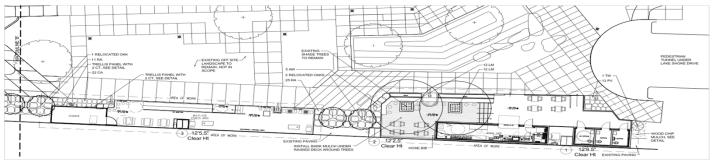




1 LANDSCAPE PLAN - WEST SECTION
SCALE: 1" = 10"-0"



2 LANDSCAPE PLAN - MIDDLE SECTION



3 LANDSCAPE PLAN - EAST SECTION



TM	TAXUS x MEDIA 'HICKSII'	HICKS YEW	42" HT x 30" W	1
	PERENNIALS, ORNAMENTAL GRA	SSES AND VINES		
CA	CALAMAGROSTIS ACUTIFLORA 'KARL FOERSTER'	KARL FOERSTER FEATHER REED GRASS	3 GALLON	47
CT	CLEMATIS TERNIFLORA	SWEET AUTUMN CLEMATIS	2 GALLON	10
HS	HELICTOTRICHON SEMPERVIRENS	BLUE OAT GRASS	1 GALLON	63
LM	LIRIOPE MUSCARI 'VARIEGATA'	VARIEGATED CREEPING LILYTURF	1 QUART	68
PV	PANICUM VIRGATUM 'SHENANDOAH'	SHENANDOAH RED SWITCH GRASS	3 GALLON	43

MAINTENANCE STATEMENT BY OWNER

THE UNDITINGUED ACRIVATE DEES THAT THE LANDICADE PLANTING PLAN ISKUM ON THE ATTACHED UNDITIONED THAN FOR THE PROPERTY AT 493 - 500 E. INDIVIDUAL P. CHORADO, LLANDIS, 6911, 1148, TO THE BEST OF THE UNDERSIGNED APPUCANT S NOWLEDGE. BEST DESIGNED AND VIAL. BE NETFALLED AMPLIANTS NOWLEDGE. BEST DESIGNED AND VIAL. BE NETFALLED AMPLIANTS NOWLEDGE. BEST DESIGNED AND VIAL. BE NETFALLED AND ALL SENDED AND THE PROPERTY AND SUBSEQUENT OWNERS IN A ACCORDANCE WITH THE REQUIREMENTS OF TITLE 19. CHAPTER 32 OF THE CHICADO MINICIPAL CODE, THE LANDISCAMON STANDARDS OF THE CHICAGO DOWNER OFROMMER. AND THE GUIDED TO THE CHICAGO DOWNER OFROMMER. AND THE GUIDED TO THE CHICAGO.

TREE PROTECTION STATEMENT BY OWNER

STING PARKWAY AND ON-SITE INTERIOR TREES ARE TO BE PROTECTED WHILE THE PROJECT IS UN INSTRUCTION AND WILL BE REPLACED BY CURRENT OR SUBSEQUENT OWNER IF DIAMAGED APRIL 10, 2020

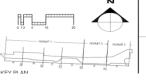
PLAN PREPARATION STATEMENT BY LANDSCAPE ARCHITECT
THE UNDERSIGNED LANDSCAPE ARCHITECT, REGISTERED IN THE STATE OF ILLINOIS, ACHIOMAGDGES
THAT THE LANDSCAPE PLANTING DAYA AND CONSTRUCTION DETRIES BROWN ON THE ATTACHED
LANDSCAPE PLANS FOR THE PROPERTY AT 496 - 500 E. RIVERWALK, CHICAGO, ELINOIS, 60011, IMS BEEN
DESIGNAD IN ACCORDANCE WITH THE RECOVERED TO OF THE TEST OF THE 10, CHOPTER 20 OF THE OFFICIAL
OFFICIAL STATES.

REGISTERED LANDSCAPE ANCHITECT

APRIL 10, 2020 DATE

ESTIMATED TIME OF PLANTING INSTALLATION
PENDING ANY DELAYS IN CONSTRUCTION, IT IS ESTIMATED THAT THE LANDSCAPE PLANTING TIME WILL
BE JUNE 15, 2020.







URBA KAYAI AND URBA CANTII

PROJ. #: 2004

ARAN BY FERLIJON

AROGED BY

FERLINGS

ATE: 04725000

CALE 1" - 19-E

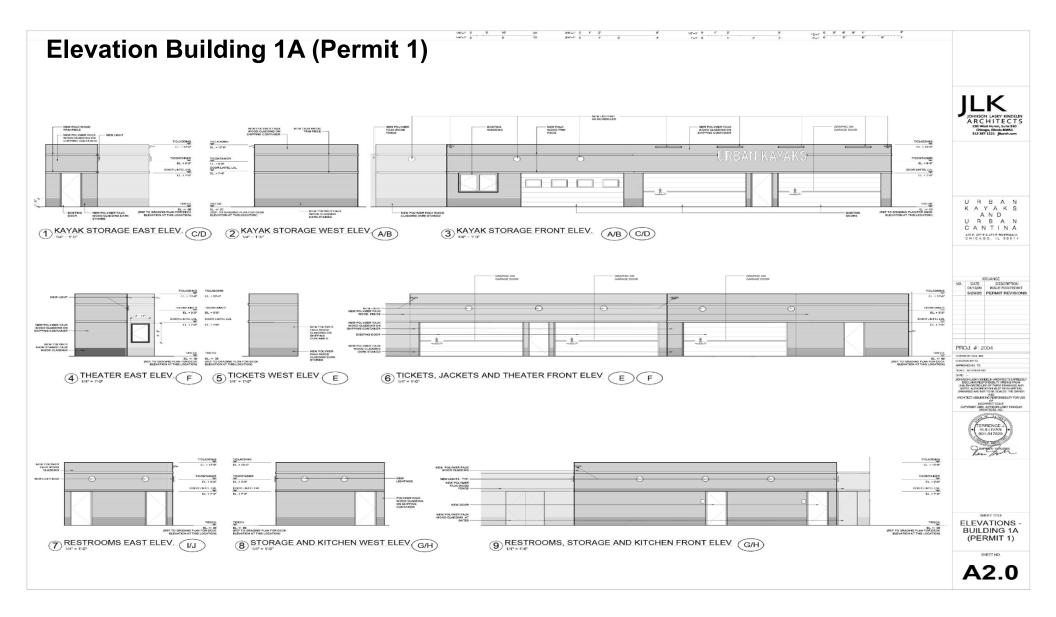
DECLARAS RESPONSESTIVA ABOOT

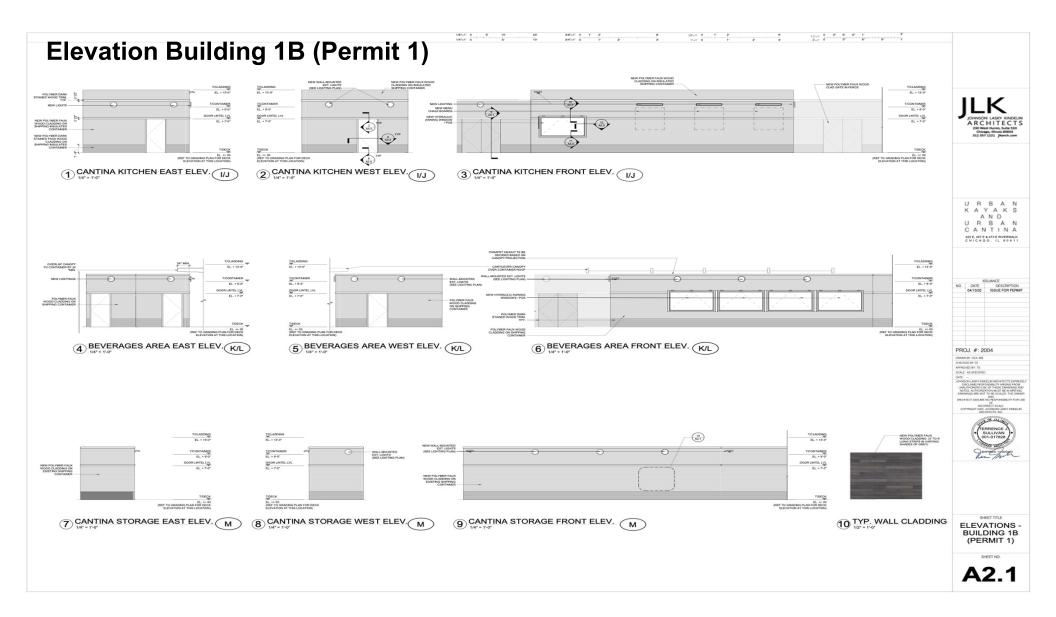
DECLARAS RE

OLICET TITLE

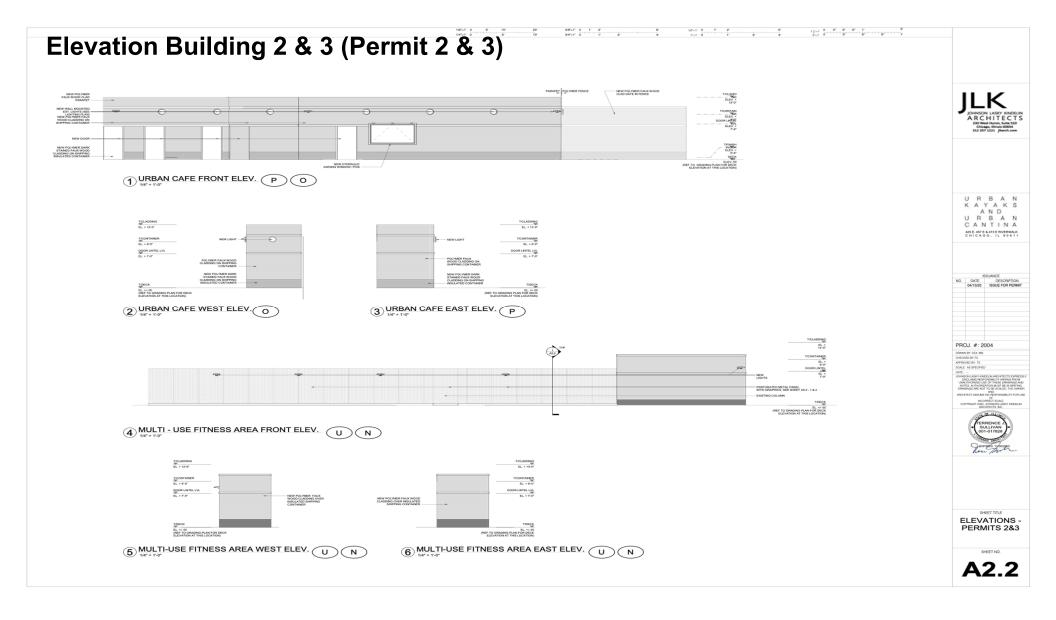
LANDSC, PLAN

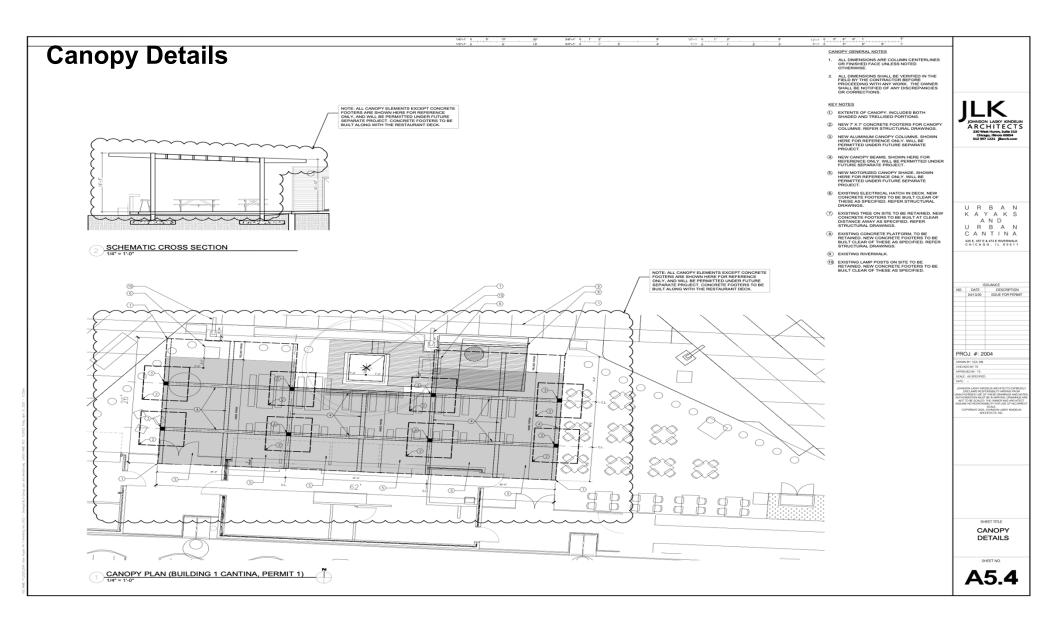
L1.





Garage Door Graphic





BUILDING MATERIALS

Zuri Premium Decking to serve as Facade on all buildings







CHICAGO RIVERWALK

TACORIO



CHICAGO, IL



Lakefront Protection - 14 Policies

- 1. Complete the publicly owned and locally controlled park system along the entire lakefront
- 2. Maintain and enhance the landscaped, spacious, and continuous character of the lakeshore parks
- 3. Continue to improve the water quality and ecological balance of Lake Michigan
- 4. Preserve the cultural, historical, and recreational heritage of the lakeshore parks
- 5. Maintain and improve the formal character and open water vista of Grant Park with no new above-ground structures permitted
- 6. Increase the diversity of recreational opportunities while emphasizing lake-oriented leisure activities
- 7. Protect and develop natural lakeshore park and water areas for wildlife habitation
- 8. Increase personal safety
- 9. Design all lake edge and lake construction to prevent detrimental shoreline erosion
- 10. Ensure a harmonious relationship between the lakeshore parks and community edges but in no instance allow private development east of Lake Shore Drive
- 11. Improve access to lakeshore parks and reduce vehicular traffic on secondary park roads
- 12. Strengthen the parkway characteristics of Lake Shore Drive
- 13. Ensure all port, water supply, and public facilities are designed to enhance lakefront character
- 14. Coordinate all public and private development within the water, park, and community zones



X DPD Recommendation

The proposal is consistent with the Purposes of that Lake Michigan and Chicago Lakefront Protection Ordinance and the Policies of the Lakefront Plan of Chicago

